U–Pb (zircon) age, petrology, and tectonic setting of the Canaan River pluton, southeastern New Brunswick, Canada

Susan Johnson^{1*}, Sandra M. Barr², Deanne van Rooyen³, and Chris E. White⁴

1. New Brunswick Department of Energy and Resource Development, Geological Survey Branch, Sussex, New Brunswick, E4E 7H7, Canada

2. Department of Earth and Environmental Science, Acadia University, Wolfville, Nova Scotia B4P 2R6, Canada

3. Department of Math, Physics and Geology, Cape Breton University, Sydney, Nova Scotia B1P 6L2, Canada

4. Nova Scotia Department of Energy and Mines, Halifax, Nova Scotia B3J 2T9, Canada *Corresponding author <susan.johnson@gnb.ca>

Date received: 27 August 2018 9 Date accepted: 04 October 2018

ABSTRACT

The Canaan River pluton comprises megacrystic monzogranite and quartz diorite to monzodiorite that is exposed in several small inliers on the Carboniferous New Brunswick Platform west of Moncton in southeastern New Brunswick. Its distinct magnetic geophysical signature and borehole data suggest that the Canaan River pluton is part of a large buried felsic to mafic intrusive body that lies at relatively shallow depths beneath flat-lying Pennsylvanian sandstone on the platform. New laser ablation ICP-MS in situ analysis of the megacrystic monzogranite yielded a U-Pb zircon concordia age of 412.6 \pm 2.1 Ma, indicating that the intrusion is of Early Devonian (upper Lochkovian) age.

The new radiometric data along with lithological, geochemical, and isotopic data suggest that the Canaan River pluton is most like the megacrystic Hawkshaw Granite of upper Lochkovian age in the Pokiok Batholith in southwestern New Brunswick. The similarities shown by these granites suggests that they may have been generated in the same complex tectonomagmatic setting related to the successive arrival of the leading edge of Ganderia and Avalonia at the composite Laurentian margin during the Salinic and Acadian orogenies.

RÉSUMÉ

Le pluton de la rivière Canaan est constitué de monzogranite mégacristallin et de diorite quartzique passant à de la monzodiorite exposée dans plusieurs petites boutonnières de la plateforme carbonifère du Nouveau-Brunswick, à l'ouest de Moncton, dans le sud-est du Nouveau-Brunswick. Sa signature géophysique magnétique distinctive et les données de puits de forage permettent de supposer que le pluton de la rivière Canaan représente une partie d'une masse intrusive felsique à mafique de forte dimension enfouie, reposant à une profondeur relativement faible sous le grès pennsylvanien horizontal de la plateforme. Une nouvelle analyse in situ par ICP-MS avec ablation au laser a attribué au monzogranite macrocristallin un âge U-Pb sur zircon concordia de 412.6 \pm 2.1 Ma, ce qui révèle que l'intrusion remonte au Dévonien précoce (Lochkovien supérieur).

Les nouvelles données radiométriques tout comme les données lithologiques, géochimiques et isotopiques laissent présumer que le pluton de la rivière Canaan est très semblable au granite mégacristallin de Hawkshaw, qui remonte au Lochkovien supérieur, dans le batholite de Pokiok, dans le sud-ouest du Nouveau-Brunswick. Les similarités entre les granites laissent supposer qu'ils pourraient avoir été produits au sein du même cadre tectonomagmatique complexe apparenté à l'arrivée successive des fronts de la Gandérie et de l'Avalonie le long de la marge composite laurentienne durant les orogenèses salinique et acadienne.

[Traduit par la redaction]

INTRODUCTION AND REGIONAL GEOLOGY

The Canaan River pluton is located on Canaan River and in the surrounding area, about 40 km west of Moncton in southeastern New Brunswick (Fig. 1). Hamilton (1962) was the first to describe the megacrystic granite on Canaan River west of Moncton (Fig. 1), but since then very little work has been done. Whalen *et al.* (1986) named the granite the Canaan River pluton and sampled it as part of a larger isotopic and geochemical study. More detailed mapping of the

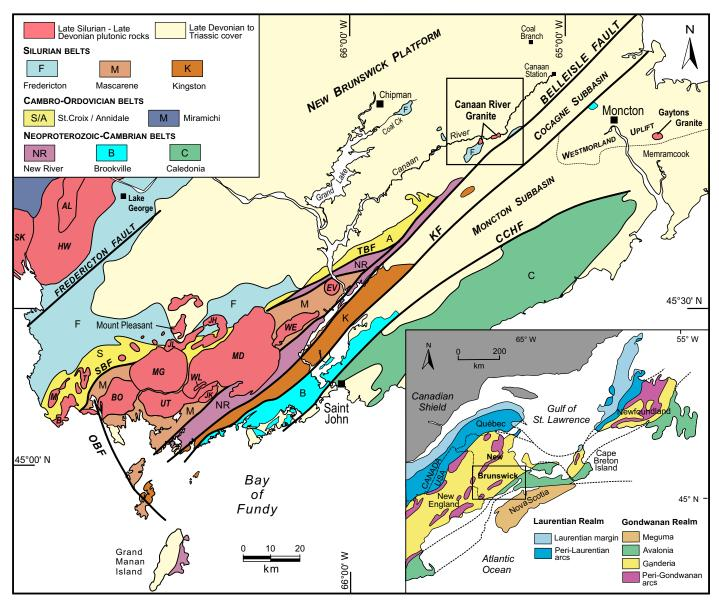


Figure 1. Map of southern New Brunswick showing major geological subdivisions and Silurian and Devonian plutonic rocks. Area outlined in black is location of figures 2 and 3. Inset map shows major tectonic elements of the northern Appalachian orogen in New England and Atlantic Canada; the area of southern New Brunswick shown in Figure 1 outlined by the box. List of Saint George Batholith unit abbreviations: B – Baring; BO – Bocabec; EV – Evandale; HW – Hawkshaw; JH – Jimmy Hill; JK – Jake Lee Mountain; JL – John Lee Brook; M – Mohannis; MD – Mount Douglas; MG – Magaguada-vic; SK – Skiff Lake; T – Tower Hill; UT – Utopia; WE – Welsford; WL – Wellington Lake. List of fault name abbreviations: CCHF – Caledonia-Clover Hill; KF – Kennebecasis; OBF – Oak Bay; SBF – Sawyer Brook; TBF – Taylors Brook.

Paleozoic inliers and surrounding Carboniferous rocks was conducted by St. Peter and Johnson (2006; 2008) and Johnson and St. Peter (2008), but the pluton has never been formally named.

The Canaan River area is largely underlain by flat-lying Pennsylvanian sandstone that is part of the Carboniferous New Brunswick Platform of Poole (1967), an area of uplifted Early Paleozoic basement within the larger Late Devonian to Lower Permian Maritimes Basin of Atlantic Canada (Roliff 1962; Bradley 1982; Gibling *et al.* 2008). The platform covers an area of over 25 000 km² and forms the roughly triangular area of Pennsylvanian Pictou Group that is exposed at surface over much of the eastern part of the province. The Pictou Group either disconformably overlies Mississippian red beds and peralkaline volcanic rocks or lies directly on pre-Carboniferous basement, as is the case with the Canaan River pluton (Ball *et al.* 1981; Fyffe and Barr 1986; Gray *et al.* 2010).

Pre-Carboniferous inliers are restricted to the southern parts of the platform between Chipman and Canaan River near the boundary between the New Brunswick Platform and the Cocagne Subbasin (Fig. 1). In addition to granite, thick turbidite sequences belonging to the Silurian Kingsclear Group of the Fredericton belt (e.g., Fyffe et al. 2011) and minor diorite are also exposed. These inliers are the surface expression of a shallow-buried basement high referred to as the "Minto-Chipman/Canaan River basement high", which was delineated by a series of shallow boreholes that were drilled during a study to determine the coal potential of the Pennsylvanian rocks (Ball et al. 1981). Twelve of the boreholes that were drilled in the Chipman and Canaan River areas intersected granodiorite, slate, phyllite, and schist at depths of less than 122 m beneath the Pennsylvanian cover. The distribution of the boreholes that intersected pre-Carboniferous rocks indicated that the boundaries of the basement high are in part controlled by parallel, northwest-trending faults, suggesting a horst-like structure (Ball et al. 1981). A regional aeromagnetic survey subsequently revealed prominent, parallel, northwest-trending linear magnetic highs, one of which appears to mark the western boundary of the predicted basement horst (Kiss et al. 2004a, 2004b, 2004c). These positive linear magnetic features were interpreted to be mafic dykes intruded into northwest-trending structures, possible feeders to Mississippian volcanic rocks present west of the Canaan River area (Thomas and Kiss 2005). Subsequent mapping has shown that in most cases the bedrock at surface directly over the linear magnetic anomalies is part of the Pictou Group, thus indicating that the dykes are at least in part buried at shallow depths beneath the sandstone cover (St. Peter and Johnson 2006; Johnson and St. Peter 2008). One exception is on Coal Creek (Fig. 1), where a less prominent, northwest-trending linear magnetic anomaly oblique to the main trend of interpreted dykes is related to a lamprophyre dyke in the Flume Ridge Formation of the Kingsclear Group (St. Peter and Johnson 2008).

The boundary between the New Brunswick Platform and the Cocagne Subbasin to the southeast (Gussow 1953; St. Peter and Johnson 2009) is the northeast-striking Belleisle Fault (Fig. 1). In southwestern New Brunswick where Carboniferous cover is lacking, the Belleisle Fault separates Neoproterozoic and Early Paleozoic rocks of the New River, St. Croix, and Annidale belts and Silurian rocks of the Mascarene and Fredericton belts to the west, from the Early Silurian Kingston belt on the east (Barr *et al.* 2002; White *et al.* 2006; Fyffe et al 2011). Immediately west of the Belleisle Fault, the Neoproterozoic and younger rocks are intruded by Late Silurian to Late Devonian granitic to gabbroic plutons of the Saint George Batholith, and even farther west by the Pokiok Batholith (Fig. 1).

The purpose of this paper is to present a U–Pb (zircon) age for a sample of megacrystic granite collected from the Canaan River pluton on Thornes Brook (Fig. 2) and to compare its chemical characteristics to plutons of similar age in southern New Brunswick.

CANAAN RIVER PLUTON

Location and distribution

The Canaan River pluton occurs in several small inliers on Canaan River and its tributary Thornes Brook in the Cherryvale - New Canaan area (Fig. 2). The largest exposures are on Canaan River north of route 112 at New Canaan where megacrystic granite outcrops sporadically along the river bank for about 700 m. At those locations the granite is overlain by nearly horizontal beds of Pennsylvanian sandstone and pebbly conglomerate of the Minto Formation. A separate inlier about 1.5 km to the west consists of dark grey diorite cut by felsic veins and pods. On Thornes Brook, megacrystic granite is exposed in three separate inliers between 2 and 3 km south of its junction with Canaan River (Fig. 2). At the southernmost location the granite intruded graded feldspathic wacke and dark grey to black siltstone and shale of the Early Silurian Digdeguash Formation of the Kingsclear Group (St. Peter and Johnson 2006; Johnson and St. Peter 2008).

Although the majority of surface exposures in the Canaan River area are Carboniferous sandstone, the aeromagnetic signature suggests that the intrusive rocks are part of a much larger plutonic complex buried beneath a relatively thin cover of Carboniferous rocks. This is illustrated on the aeromagnetic map, which shows the granite and diorite on Canaan River clearly evident as magnetic low and high areas, respectively (Fig. 3). Based on the strength and arcuate shape of the aeromagnetic response, Thomas and Kiss (2005) proposed that a large mafic/felsic intrusive complex underlies an area of over 200 km². A coincident positive gravity anomaly associated with the intrusive complex (Thomas and Kiss 2005; their figure 19) suggests that the mafic components are predominant. An obvious truncation of the magnetic highs associated with the Digdeguash Formation by the Canaan River intrusive complex is also evident on the magnetic map (Fig. 3). A northwest-trending, linear magnetic high interpreted to be a mafic dyke is also apparent in the upper left corner on Figure 3. As previously noted, similar northwest-trending dykes delineate the boundaries of horst and graben structures to the west and here it appears to partially cut the arcuate magnetic high associated with the intrusion. Although not shown, a positive gravity anomaly associated with the mafic rocks in the intrusive complex is also truncated sharply to the east along this lineament. It is interesting to speculate that the semicircular magnetic high that is cut-off at the northern map boundary is the continuation of the Canaan River intrusive complex that has been offset sinistrally by a northwest-trending fault; unfortunately, no deep borehole data are available in this area to confirm or refute this hypothesis.

The boreholes drilled in the area indicate that the thickness of Carboniferous sandstone overlying the intrusion is variable. Granite and granodiorite were encountered at 30 and 40 m below surface in boreholes 219 and 220 near Canaan River, but only 9 km to the north, boreholes 172 and

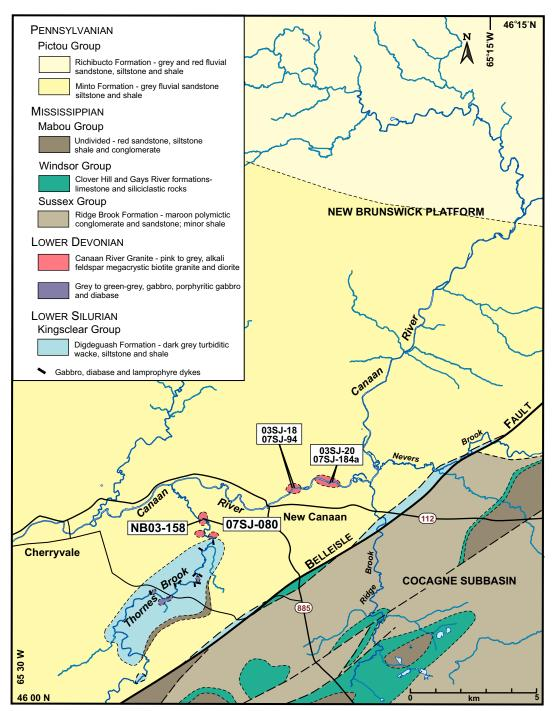


Figure 2. Bedrock geological map of the southeastern New Brunswick Platform and Cocagne Subbasin. Numbers denote the locations of geochronological and geochemical samples.

196 to 198 penetrated Carboniferous sandstone for the entire depth of 122 m, although the magnetic response is still quite strong in that area (Fig. 3). Granite was intersected even deeper in hydrocarbon exploration boreholes drilled nearly 40 km to the northeast at Canaan Station and Coal Branch (Fig. 1), at depths of 330 and 362 m, respectively. Based on gravity data and the presence of fresh biotite and hornblende in the cuttings, St. Peter and Fyffe (1990) argued that the granite encountered in these deep boreholes is likely part of a buried Devonian pluton that is contiguous with the Canaan River pluton.

Petrography

The main textural variety in the Canaan River pluton is pink to grey, very coarse- to medium-grained monzogranite containing potassium feldspar phenocrysts up to 6 cm in length, although 2 cm is more common (Fig. 4a). The

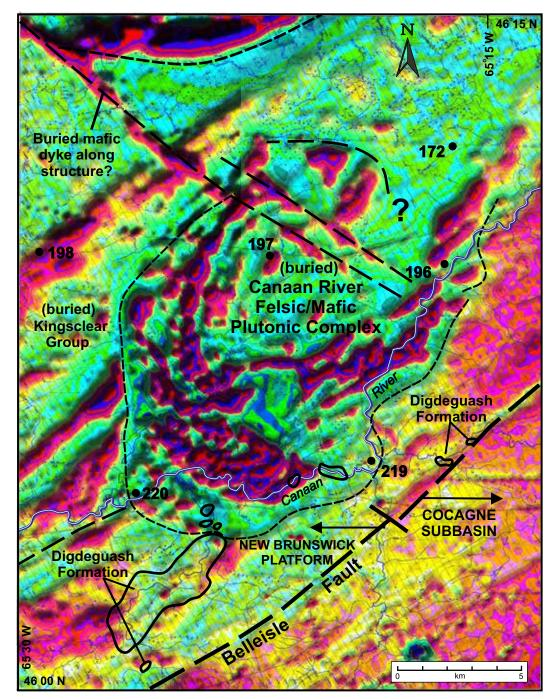


Figure 3. First vertical derivative magnetic map showing the same area as in Figure 2. Geophysical interpretation modified from Thomas and Kiss (2004) shows interpreted contacts of the Canaan River composite pluton (dashed black lines) beneath Pennsylvanian cover. Solid black lines show areas on the New Brunswick Platform where pre-Carboniferous outcrop was observed, including the Canaan River pluton. Black circles with numbers show location of boreholes with borehole catalogue number (http://www1.gnb.ca/0078/GeoscienceDatabase/Borehole/Search.asp).

monzogranite consists of approximately equal amounts of amounts of plagioclase, orthoclase, and quartz, and about 10% biotite. Apatite and zircon are abundant accessory phases, mainly as inclusions in biotite (Figs. 4b, c). Opaque phases are rare. Pink to grey aplite, biotite-rich fine-grained granite and microgranite porphyry dykes, and locally pegmatitic feldspar dykes were observed to have cut the monzogranite. On Thornes Brook the monzogranite contains large xenoliths of garnet-bearing metasedimentary rocks likely derived from the adjacent Digdeguash Formation. The latter contains abundant dykes of dark grey, fine-grained to medium-grained gabbro and plagioclase porphyry (Fig. 2), but the relationship of these mafic dykes to the Canaan River pluton is not known.




Figure 4. (a) Photograph of a cut slab from dated sample 07SJ-80 showing large alkali-feldspar megacrysts. (b) Photomicrograph of sample NB03-158 in plane polarized light; width of image is about 3 mm. Image shows quartz (clear), plagioclase, and biotite (shades of brown) partly altered to chlorite. Biotite has abundant inclusions of apatite (white) and zircon (high relief). (c) Same as (b) except with crossed polars.

The dioritic inlier in Canaan River consists of dark grey, medium-grained quartz diorite to monzodiorite with felsic pods and veins. The rock consists of plagioclase, quartz, microcline, hornblende, and biotite, with accessory apatite, titanite, and magnetite.

LASER ABALATION ICP-MS U-PB GEOCHRONOLOGY

Methods

A 1 kg sample (07SJ-080) of megacrystic granite from the Canaan River pluton was sent to Overburden Drilling Management (ODM) in Ottawa, Ontario, for electro-pulse disaggregation and initial zircon separation. Zircon grains for dating were then picked from the zircon concentrates at Cape Breton University. Selected grains were mounted in an epoxy-covered thin section at the University of New Brunswick, Fredericton, polished to expose the centres of the zircon grains, and imaged using cold cathodoluminescence to identify internal zoning and inclusions. These images were used to select ablation points (30 μ m diameter), avoiding any visible inclusions, cracks, or other imperfections.

U and Pb isotopic compositions were measured using the Resonetics S-155-LR 193 nm Excimer laser ablation system connected to an Agilent 7700× quadrupole inductively coupled plasma - mass spectrometer in the Department of Earth Sciences at the University of New Brunswick, following the procedure outlined by McFarlane and Luo (2012). Data reduction was done in-house using Iolite software (Paton et al. 2011) to process the laser output into data files, and further reduced for U-Pb geochronology using VizualAge (Petrus and Kamber 2012). VizualAge outputs included uncorrected U-Pb ratios that were used to calculate ²⁰⁴Pb-based corrections (Andersen 2002) and ²⁰⁸Pb-based corrections. Data were filtered using ²⁰⁴Pb as a monitor. In this sample no corrections were applied to any data, which are presented in the Appendix, where those used in calculating the concordia age reported below are highlighted. Data points included in the concordia calculations and reported here are grains that are 98% to 101% concordant and do not require a correction for common Pb (²⁰⁴Pb <80 counts per second).

Concordia ages were calculated using Isoplot versions 3.75 and 4.15 (Ludwig 2003, 2012). Ages are reported at 95% confidence, with decay-constant errors included in the calculations. The calculated concordia ages overlap with the weighted mean ages for the samples using all near-concordant data. ²⁰⁶Pb/²³⁸U ages are used in all the probability distribution calculations. The calculated concordia ages for reference materials FC1 and Plesovice during this analytical run are 1098.8 ± 2.5 Ma and 337.9 ± 2.4 Ma respectively, data for all reference materials are included in the Appendix.

Results

The zircon grains in sample 07SJ-080 range from dark

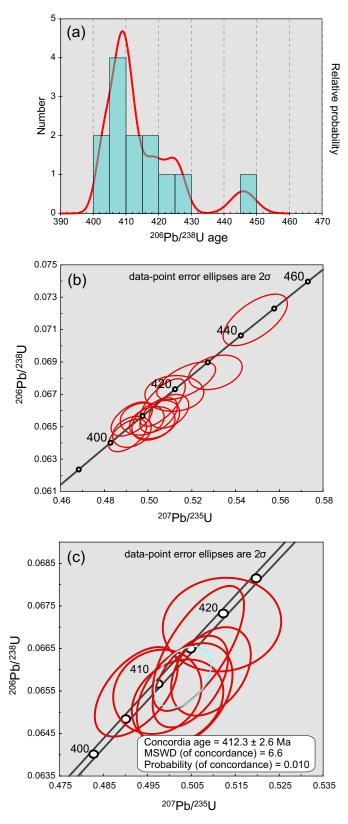


Figure 5. (a) Histogram (blue) and probability plot (red line) showing 206 Pb/ 238 U zircon ages that are 98–101% concordant. (b) Concordia diagram showing data that are 98–101% concordant. (c) Concordia diagram using 8 concordant grains that yielded a concordia age of 412.3 ± 2.6 Ma. Abbreviation MSWD is mean square of weighted deviates.

yellow to clear and are acicular to elongate and euhedral in shape. Most of the grains are $<30 \ \mu m$ in size, but larger grains in the 50-100 µm range were picked for analysis. In CL most of the larger grains show clear oscillatory zoning typical of igneous zircon grains. The 206Pb/238U ages of grains between 98% and 101% concordant range between ca. 400 Ma and 425 Ma with one older grain at ca. 445 Ma (Figs. 5a and b). The main cluster of near-concordant grains (n = 8)yielded a concordia age of 412.3 ± 2.6 Ma (Fig. 5c), which we interpret as the best estimate of the igneous crystallization age of the rock. While both the MSWD and probability of concordance can be improved by using fewer grains in the concordia calculation, we prefer the approach of including as many grains as possible in order to get a representative concordia age. This concordia age overlaps with the weighted mean age of all the 98–101% concordant grains at 411.5 \pm 4.7 Ma at 95% confidence. Three older grains with ²⁰⁶Pb/²³⁸U ages of 423.1, 426.3 and 445.9 are interpreted as either inherited or anticrystic grains formed from essentially comagmatic and related magma. Younger discordant grains are interpreted as results of Pb loss.

GEOCHEMISTRY

Four samples of megacrystic monzogranite and two samples of diorite were selected from the Canaan River pluton for whole-rock chemical analysis (Table 1). All samples were analyzed for major and trace elements, and three of the samples (two of monzogranite and one of diorite) also for rare-earth elements. Analyses for one additional sample of megacrystic granite (P9-WXNB353) from Whalen et al. (1996) were also utilized. To facilitate discussion of the geochemistry, analyses for granites of similar Lower Devonian (upper Lochkovian) age in the Saint George Batholith (John Lee Brook and Wellington Lake plutons) and Pokiok Batholith (Hawkshaw Granite) were plotted on the geochemical diagrams for comparison. The analyses for the John Lee Brook Granite include samples 85MM154B, 7f1/87 and 7g76/87 from McLeod (1990) and P8-WXNB350 from Whalen et al. (1996). The one set of analyses from the Wellington Lake Granite (sample 15-72) is from Mohammadi et al. (2017). The set of twelve analyses for the Hawkshaw Granite are from Whalen (1993).

The five monzogranite samples from the Canaan River pluton range in SiO₂ content between 67% and 70%, and the two quartz diorite samples have 55% and 59% SiO₂ (Table 1). Based on major-element components, the felsic rocks vary from granite to quartz monzonite and granodiorite; the Canaan River dioritic samples are quartz monzodiorite (Fig. 6a). The Canaan River and all of the other upper Lochkovian age granite samples plot in the high-K field on the silica versus K₂O diagram with the exception of the shoshonitic Wellington Lake Granite (Mohammadi *et al.* 2017) (Fig. 6b). On the aluminum saturation index (ASI) diagram, the Canaan River monzogranite samples plot in and near the field defined by chemical data from twelve samples of the

Table 1. Major and trace element compositions of samples from Canaan River pluton.Coordinates are UTM Zone 20.

| Sample | 07SJ-80 | 07SJ-184a | NB03-158 | 03SJ-20 | 03SJ-18 | 07SJ-94 |
|--------------------------------|----------|-----------|-----------|---------|---------|---------|
| Easting | 314368.4 | 319480.2 | 314346.4 | 319477 | 318137 | 318110 |
| Northing | 5104256 | 5105678.8 | 5104252.9 | 5105728 | 5105462 | 5105488 |
| Major oxides | (wt. %) | | | | | |
| SiO ₂ | 67.42 | 69.97 | 69.39 | 67.78 | 58.82 | 55.30 |
| TiO ₂ | 0.52 | 0.41 | 0.39 | 0.45 | 1.03 | 1.23 |
| Al_2O_3 | 14.84 | 15.21 | 14.72 | 15.52 | 16.68 | 16.09 |
| Fe ₂ O ₃ | 4.45 | 3.30 | 3.30 | 3.34 | 6.29 | 8.11 |
| MnO | 0.12 | 0.08 | 0.09 | 0.08 | 0.13 | 0.17 |
| MgO | 0.95 | 0.69 | 0.71 | 0.75 | 3.51 | 4.14 |
| CaO | 2.50 | 1.80 | 1.63 | 2.10 | 6.28 | 6.45 |
| Na ₂ O | 3.50 | 3.15 | 3.11 | 3.29 | 3.65 | 3.61 |
| K ₂ O | 3.40 | 5.12 | 4.19 | 4.85 | 2.22 | 2.66 |
| P_2O_5 | 0.17 | 0.13 | 0.14 | 0.14 | 0.34 | 0.33 |
| Total | 98.70 | 100.60 | 99.16 | 98.81 | 99.64 | 99.02 |
| Trace element | ts (ppm) | | | | | |
| Rb | 154 | 173 | 172 | 166 | 66 | 86 |
| Cs | 9.2 | 4.5 | | | | 3.4 |
| Ba | 632 | 977 | 874 | 926 | 450 | 605 |
| Sr | 196 | 181 | 157 | 179 | 385 | 351 |
| Ga | 22 | 18 | 18 | 19 | 19 | 21 |
| Та | 1.2 | 0.9 | | | | 1.4 |
| Nb | 13 | 10 | 13 | 14 | 15 | 18 |
| Hf | 6.7 | 5.4 | | | | 5.1 |
| Zr | 223 | 193 | 210 | 194 | 185 | 166 |
| Y | 30 | 22 | 22 | 32 | 27 | 35 |
| Th | 15.9 | 16.9 | 5 | 13 | 6 | 10.3 |
| U | 4.2 | 3.9 | 1 | 5 | 2 | 3.1 |
| La | 40.1 | 36.3 | | | | 39.3 |
| Ce | 81.8 | 70.0 | | | | 86.1 |
| Pr | 10.0 | 7.3 | | | | 10.8 |
| Nd | 34.3 | 26.6 | | | | 37.6 |
| Sm | 6.9 | 6.0 | | | | 7.7 |
| Eu | 1.3 | 1.4 | | | | 1.9 |
| Gd | 6.2 | 5.0 | | | | 6.9 |
| ТЪ | 1.0 | 0.8 | | | | 1.1 |
| Dy | 5.7 | 4.3 | | | | 6.5 |
| Но | 1.1 | 0.8 | | | | 1.3 |
| Er | 3.2 | 2.4 | | | | 3.6 |
| Tm | 0.47 | 0.35 | | | | 0.52 |
| Yb | 2.9 | 2.1 | | | | 3.2 |
| Lu | 0.44 | 0.32 | | | | 0.47 |
| Cr | 30 | 70 | 5 | | 49 | 90 |
| Ni | 10 | 20 | 1.5 | 34 | 8 | 10 |
| Со | 6 | 5 | 76 | 48 | 58 | 23 |
| Sc | 11 | 8 | | | | 22 |
| V | 49 | 32 | 54 | 60 | 148 | 173 |
| Cu | 30 | 20 | 130 | | 14 | 30 |
| Pb | 30 | 25 | 16 | 38 | 12 | 20 |
| Zn | 100 | 30 | 51 | 51 | 72 | 120 |

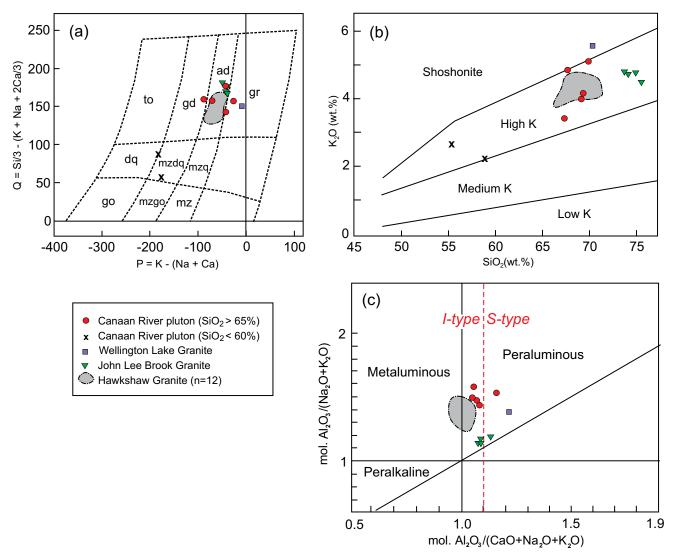


Figure 6. Major element characteristics of megacrystic monzogranite and quartz diorite samples from the Canaan River pluton (Table 1) and temporally equivalent Hawkshaw, John Lee Brook, and Wellington Lake granites (data from McLeod 1990; Whalen 1993; Whalen *et al.* 1996; Mohammadi *et al.* 2017). (a) P-Q classification of Debon and LeFort (1983). Abbreviations: ad – adamellite, dq – quartz diorite, gd – granodiorite, go – gabbro, gr – granite, mz – monzonite, mzq – quartz monzonite, mzdq – quartz monzodiorite, mzgo - monzogabbro, to – tonalite. (b) Silica versus K_2O diagram with fields after Le Maitre *et al.* (1989). (c) Shand aluminium saturation index (ASI) plot with fields after Maniar and Piccoli (1989). Vertical dashed line at ASI = 1.1 Red circles are monzogranite and X symbols are quartz diorite samples.

Hawkshaw Granite from Whalen (1993), although the former samples are slightly more peraluminous (Fig. 6c). The Canaan River samples plot near the upper limit (<1.1) for I-type granite and transitional to S-type granite (Chappell and White 1974, 2001), which is similar to the S-type John Lee Brook Granite, although the latter is slightly more alkaline (Fig. 6c).

Both the felsic and mafic components of the Canaan River pluton exhibit similar rare-earth element (REE) patterns, with enrichment in light REE, small negative Eu anomalies, and relatively flat but slightly decreasing heavy REE profile (Fig.7a). The overall abundance of REE decreases with increasing SiO₂ content in the samples and is highest in the quartz diorite sample (~55% SiO₂) and lowest in the mon-

zogranite sample 07SJ-184a (~70% SiO₂), consistent with fractionation of REE-bearing minerals such as apatite and zircon. The quartz diorite also has slightly lower abundances of most large-ion-lithophile elements (LILE), with the exceptions of Sr and Eu (Fig. 7b), consistent with differentiation and fractional crystallization of plagioclase. The Hawkshaw Granite samples show nearly identical trace element patterns, although with lower Ba (Fig. 7b). The John Lee Brook and Wellington Lake granites are also enriched in light REE relative to heavy REE but have much larger negative Eu anomalies than the Canaan River and Hawkshaw (Figs. 7a, c). The single Wellington Lake sample also has the highest absolute abundances of REE consistent with its A-type chemistry (Mohammadi *et al.* 2017). In contrast to

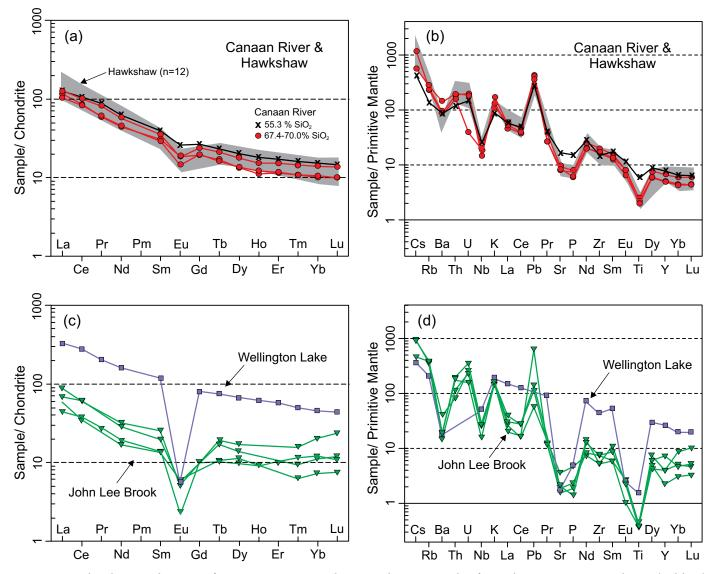


Figure 7. Multi-element diagrams for monzogranite and quartz diorite samples from the Canaan River pluton (Table 1) compared to the Hawkshaw, John Lee Brook, and Wellington Lake granites (data from McLeod 1990; Whalen 1993; Whalen *et al.* 1996; Mohammadi *et al.* 2017). (a) and (c) Chondrite-normalized rare earth element profiles; normalization values are from Boynton (1984). (b) and (d) Primitive mantle-normalized extended element spider diagram; normalization values are from Sun and McDonough (1989).

all of the other samples the majority of John Lee Brook samples are enriched in the heaviest REE (Fig. 7c). The Canaan River, Hawkshaw, and John Lee Brook samples all have negative Nb and Ti anomalies, suggesting a subduction component or assimilation of an upper crustal material (Figs. 7b, d) consistent with the positions of most of the samples in the overlapping volcanic-arc and post-collisional granite fields (Fig. 8a) and in the field for slab failure plutons (Fig. 8b) on tectonic setting discrimination diagrams. Some of the Hawkshaw samples plot toward the within-plate granite field, as does the single Wellington Lake sample, but the latter has significantly higher Y (Fig. 8b).

The Canaan River monzogranite samples plot in or near the boundary of the combined field of I- and S- granites on diagrams that distinguish those granite types from A-type granitoids but near the upper limit in all of Ga/Al ratio and alkali element oxide and Zr contents (Figs. 9a, b). However, they do not show characteristics of evolved I- and S-type granites (Figs. 9c, d). The Hawkshaw granite dataset overlaps the Canaan River samples on diagrams utilizing Ga/Al ratio and alkali element oxide and Zr contents to distinguish I- and S-type granites from A-type granites (Figs. 9a, b) and are similarly unevolved to slightly more evolved than the Canaan River samples (Figs. 9c, d). In contrast, the Wellington Lake granite plots clearly as A-type (Figs. 9a–d), as determined previously by Mohammadi *et al.* (2017) and the John Lee Brook near the boundary of I- and S-types (Figs. 9a, b), but clearly in the fractionated granite field (Figs. 9c, d).

Mohammadi *et al.* (2017) observed that La/Yb and epsilon Nd values varied systematically across the Saint George

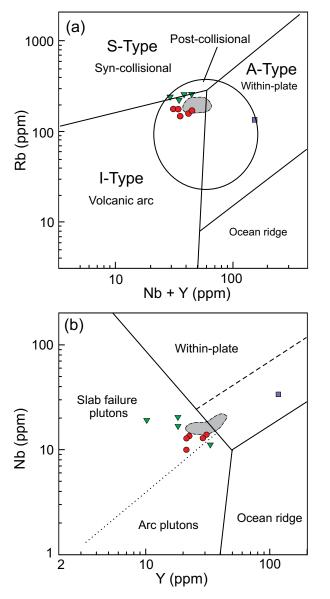


Figure 8. Monzogranite samples from the Canaan River pluton (Table 1) and the Hawkshaw, John Lee Brook, and Wellington Lake granites (data from McLeod 1990; Whalen 1993; Whalen *et al.* 1996; Mohammadi *et al.* 2017) plotted on tectonic setting discrimination diagrams for granitic rocks. Grey shaded field represents 12 samples from the Hawkshaw pluton from Whalen (1993). (a) Rb versus Y + Nb; (b) Nb versus Y. Fields are after Pearce *et al.* (1984), with post-collisional field in (a) from Pearce (1996), S-, I- and A-type granite fields in (a) from Christiansen and Keith (1996) and the slab failure-arc dividing line in (b) from Hildebrand and Whalen (2015).

Batholith from southeast to northwest and demonstrated that the Early Devonian plutons in the northwest have considerably higher La/Yb ratios and lower epsilon Nd values than the Late Silurian plutons in the southeast. The La/Yb values determined for the Canaan River pluton range from 12.3 to 17.3, and therefore are significantly lower than those of the younger megacrystic Jimmy Hill, Magaguadavic, and Gaytons granites, but are comparable to the John Lee Brook and Hawkshaw granites of similar age (Table 2). However, when comparing the epsilon Nd data, the intrusions in the Saint George Batholith are mostly isotopically positive, ranging from + 3.3 for the A-type Welsford Granite to slight-ly negative - 0.4 for the S-type Tower Hill pluton (Whalen *et al.* 1994, 1996). In contrast, both the Canaan River and Hawkshaw granites have relatively high isotopically negative epsilon Nd values of - 2.0 and - 2.5, respectively, indicating that melting of surpracrustal material was involved in the generation of both of these granites (Whalen *et al.* 1996).

DISCUSSION

Late Silurian to Late Devonian intrusions are abundant in all lithotectonic belts northwest of the Belleisle Fault in southern and central New Brunswick (Figs. 1, 10). In contrast, the only known plutons of this age in Ganderian belts southeast of this fault are the ca. 390 Ma Gaytons Granite and similar granite intersected at depth in several boreholes on the buried Westmorland uplift (Barr et al. 2007; St. Peter and Johnson 2009). Devonian megacrystic varieties like that on Canaan River occur only in the Gaytons Granite, the Magaguadavic and Jimmy Hill granites in the Saint George Batholith and the Hawkshaw Granite in the Pokiok Batholith. The Gaytons Granite is composed main-ly of megacrystic quartz monzonite that yielded a Middle Devonian U-Pb (zircon) age of 390 ± 0.5 Ma (Barr et al. 2007), so is significantly younger than the 412.3 \pm 2.6 Ma age determined for the Canaan River pluton. The host rocks of the Gaytons Granite are not exposed but the intrusion is chemically and mineralogically identical to and the same age as quartz monzonite drilled beneath Carboniferous strata south of Moncton and associated with buried anorthosite and ferronorite of the Lower Coverdale plutonic suite (White 1996; Barr et al. 2007; Tesfai 2011; Miller et al. 2018). It is unlikely that the Canaan River pluton is related to the Middle Devonian A-type Gaytons Granite (Barr et al. 2007). Indeed, documentation of many tens of kms of post-Devonian movement on the Belleisle Fault (Waldron et al. 2015) make any links between the Gaytons and Canaan Riv-er plutons unlikely.

The Saint George Batholith west of the Belleisle Fault (McLeod 1990; Mohammadi *et al.* 2017) is divided into three main groups based on age and petrogenetic characteristics: (1) Late Silurian bimodal A-type plutons (Bocabec, Utopia, Jake Lee, Welsford and Wellington Lake); (2) Early Devonian I – and S –type felsic intrusions (Magaguadavic, Jimmy Hill, John Lee Brook and Tower Hill), and (3) a much younger suite of Late Devonian fractionated I– type intrusions (Mount Douglas and satellite plutons). The megacrystic Magaguadavic and Jimmy Hill granites are also younger than the granite on Canaan River, as they have Early Devonian (Emsian stage) U–Pb (zircon) ages of 396 ± 1 Ma (Bevier 1990) and 403 ± 2 Ma (Davis *et al.* 2004),

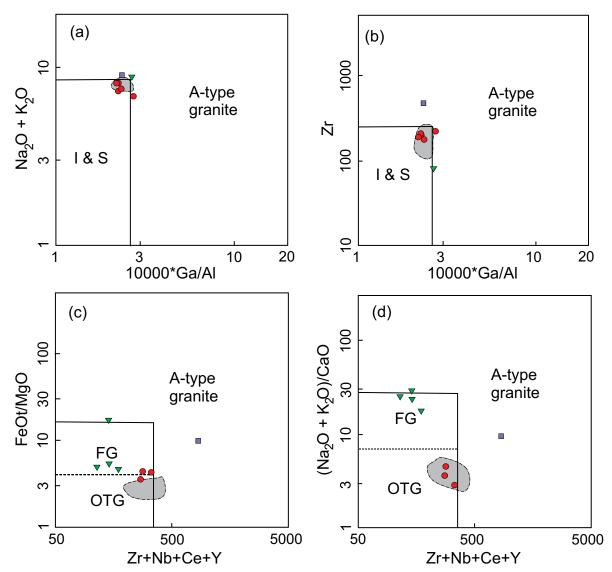


Figure 9. Plot of chemical data for the Canaan River pluton on diagrams to discriminate A-type from other granite types from Whalen *et al.* (1987). (a) Na₂O+K₂O (in weight %) against Ga/Al; (b) Zr (in ppm) against Ga/Al; (c) FeOt/MgO against Zr+Nb+Ce+Y (in ppm); (d) Na₂O+K₂O/CaO against Zr+Nb+Ce+Y (in ppm). Abbreviations: FG – fractionated M-, I-, and S-type granites; OTG – unfractionated M-, I- and S-type granites.

respectively. The only granite in the Saint George Batholith similar in age to the Canaan River pluton are the garnetiferous, two-mica John Lee Brook Granite and the Wellington Lake biotite granite both of which have upper Lochkovian ages of 413.3 \pm 1 Ma and 415.5 \pm 2.1, respectively (Mohammadi *et al.* 2017), however as described above they are different compositionally and geochemically than the Canaan River pluton.

The Pokiok Batholith is situated about 50 km northwest of the Saint George Batholith, on the west side of the Fredericton Fault (Venugopal 1979; McCutcheon *et al.* 1981; Lutes 1987; Whalen 1993; and Yang *et al.* 2008) (Fig. 1). The batholith intruded rocks of the Fredericton belt on its southeastern side and Cambrian to Early Ordovician rocks of the Miramichi belt (van Staal and Fyffe 1991; Fyffe 2001) along its northwestern side. All of the plutons in the Pokiok Batholith are Early Devonian (Bevier and Whalen 1990a, 1990b; Mc-Leod et al. 2003; Beal et al. 2010) and have chemical characteristics typical of I-type granitoids (Whalen 1993; Yang et al. 2008). A U-Pb (titanite) age of 411 ± 2 Ma (Bevier and Whalen 1990a, 1990b) for the Hawkshaw Granite, and a 414 \pm 2 Ma (U-Pb zircon) age for related granodiorite at depth in the Lake George area (McLeod et al. 2003; Leonard et al. 2006; Lentz et al. 2016) indicate that the Hawkshaw Granite is the only megacrystic granite in the region known to be similar in age to the Canaan River pluton. Despite having no radiometric age control and chemical data from only one sample, Whalen et al. (1996) noted the lithological and geochemical similarities between the Canaan River and Hawkshaw megacrystic granites and our dating and geochemical data presented above further support a link between these two granites.

| Plutonic Name | Age (Ma) | ASI | La/Yb | $^{\epsilon}Nd^{(T)}$ |
|-----------------|---------------|---------------|-------------|-----------------------|
| Gaytons | 390 ± 0.5 | 0.94 (n = 4) | 22.5 - 32.4 | +0.3 |
| Magaguadavic | 396 ± 1 | 0.95 (n = 5) | 24.3 - 29.3 | +1.5 |
| Jimmy Hill | 403 ± 2 | 1.04 (n = 6) | 20.7 - 31.2 | |
| Hawkshaw | 411 ± 2 | 1.00 (n = 12) | 10.0 - 20.9 | -2.5 |
| Canaan River | 412.3 ± 2.6 | 1.09 (n = 5) | 12.3 - 17.3 | -2.0 |
| John Lee Brook | 413.3 ± 2.1 | 1.10 (n = 4) | 5.5 - 12.0 | +0.2 |
| Wellington Lake | 415.5 ± 2.1 | 1.21 (n = 1) | 10.8 | |

 Table 2. Radiometric ages, aluminum saturation index (ASI), La/Yb and epsilon Nd values for selected Devonian granites in southern New Brunswick.

Geochemical and isotopic data sources: Gaytons Granite - our unpublished data, Barr *et al.* (2007) and Samson *et al.* (2000); Magaguadavic, Jimmy Hill and John Lee Brook granites - McLeod (1990) and Whalen *et al.* (1994, 1996); Hawkshaw Granite - Whalen (1993); Canaan River Granite - this study and Whalen *et al.* (1996). Wellington Lake - Mohammadi *et al.* (2017). Note: # of samples used to determine range in La/Yb values is the same as ASI, except for Canaan River pluton where N = 3 for La/Yb.

The systematic changes in isotopic and geochemical characteristics observed across the Saint George Batholith by Mohammadi et al. (2017) are similar to those previously observed by Whalen et al. (2006) across a major suture zone in central Newfoundland. This led Mohammadi et al. (2017) to suggest that the changes were reflecting the position of these granites relative to the Acadian suture zone. The Belleisle Fault is a major structure that separates the Silurian Kingston arc and Mascarene backarc basin that formed above a northwest-directed subduction zone beneath the trailing edge of Ganderia (Fyffe et al. 1999, 2011; Barr et al. 2002). The older parts of the Saint George Batholith were emplaced following the arrival of Avalonia during the middle Silurian onset of the Acadian orogeny (Fyffe et al. 1999, 2009, 2011; Barr et al. 2002; van Staal et al. 2009; Mohammadi et al. 2017).

Whalen *et al.* (2006) attributed the changes in La/Yb and epsilon Nd values over time in Newfoundland, to slab breakoff and the transition from shallow-level melting of juvenile crust adjacent to the suture zone to deeper-level melting of old granitic basement farther away in the backarc area. Mohammadi *et al.* (2017) invoked the same model to explain the shift from older bimodal, A-type magmatism to felsic I- and S-type magmatism in the Saint George Batholith, suggesting it reflected the change from an extensional tectonic regime in the Masacrene backarc basin to a transpressional environment related to the continued convergence of the Avalonian microplate and slab-break off closer to the telescoped boundary between the Fredericton Trough, St. Croix belt, and Mascarene backarc basin (Fyffe *et al.* 2011).

The Canaan River, Hawkshaw, and John Lee Brook granites all exhibit strong negative Nb and Ti anomalies typical of arc-related rocks. However, the arc-like signature could be inherited from upper crustal source rocks as all of these granites were emplaced into rocks of the Fredericton trough, interpreted as a foredeep basin formed during loading of the passive margin of the Tetagouche backarc basin by the overriding Brunswick subduction complex (van Staal *et al.* 2003). The signature may also be indicative of slab-breakoff during the Acadia orogeny, as postulated by Whalen *et al.* (2006).

The arrival of the leading edge of Ganderia at the Laurentian margin and subsequent inversion of the Fredericton Trough during the terminal Salinic orogeny coincided with the arrival of Avalonia at its trailing edge and the onset of the Acadian orogeny, resulting in a highly complex geodynamic setting (e.g., van Staal et al. 2009; van Staal and Barr 2012). The mechanism by which the Pokiok Batholith and other plutons in the Central Plutonic belt were generated has been ascribed to crustal thickening following Salinic orogenesis and/or underthrusting of Ganderia's trailing edge by the leading edge of Avalonia (van Staal et al. 2009; Wilson and Kamo 2016). The Early Devonian units of the Pokiok Batholith (e.g., Hawkshaw) and Saint George Batholith (e.g., John Lee Brook), as well and the Canaan River pluton (Fig. 10) were emplaced immediately after these terranes and their Silurian cover were telescoped into an area less than 150 km wide due to orthogonal shortening (Mohammadi et al. 2017). The current position of the Canaan River pluton suggests that the older A-type, bimodal intrusions proximal to the Acadian suture were cut out along the Belleisle and other faults in the Canaan River area by regional-scale strike slip faulting (Fig. 1).

CONCLUSIONS

The Canaan River pluton was emplaced into rocks of the

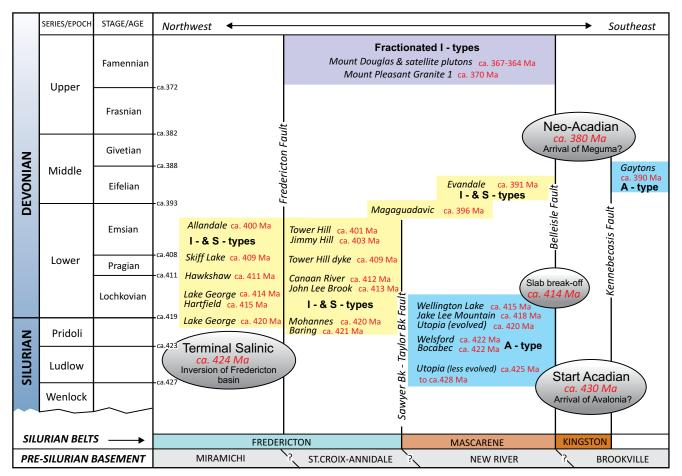


Figure 10. Panel diagram illustrating the types and ages of Late Silurian and Devonian plutonism in southern New Brunswick and their spatial and temporal relationship to major orogenic cycles. Diagram was compiled from sources cited in the text.

Fredericton trough during the Lochkovian stage of the Early Devonian. Although its current position immediately west of the Belleisle Fault appears to suggest that it is in a similar tectonostratigraphic position as the southern parts of the Saint George Batholith, the ages and isotopic and chemical characteristics of the latter intrusions are considerably different. Although the isolated location and limited exposures of the Canaan River pluton make regional correlations uncertain, its tectonostratigraphic setting, U-Pb age and geochemical data presented above indicate that the Canaan River pluton is more similar to units on the northwestern margin of the Saint George Batholith and especially the Hawkshaw Granite of the Pokiok Batholith, emplaced into sedimentary rocks of the Fredericton Trough. This interpretation indicates that the older A-type, bimodal intrusions proximal to the Acadian suture have been cut out along the Belleisle Fault in the Canaan River area by regional-scale strike slip faulting, thus explaining the termination of the Saint George Batholith and the whole Coastal Maine Magmatic Province.

The similarity of the Canaan River pluton to the Hawkshaw Granite also raises the possibility of the potential for the Canaan River pluton to host tungsten and/or intrusion-related gold - antimony mineralization, as studies on the Lake George Antimony deposit suggest that it is related to granodiorite that has been genetically linked to the Hawkshaw phase of the batholith (Seal *et al.* 1985; Lentz *et al.* 2002; Yang *et al.* 2002, 2008; Thorne and McLeod 2003; Thorne 2005).

ACKNOWLEDGEMENTS

We thank Dr. Chris McFarlane and Brandon Boucher for assisting D. van Rooyen with the U–Pb dating at the University of New Brunswick and for providing invaluable advice in processing and interpreting the age data. We also thank journal reviewers Joe Whalen and Dave Lentz and editor David West for their helpful comments. Sandra Barr's work in New Brunswick has been funded mainly by Research Agreements with the New Brunswick Department of Energy and Resource Development.

REFERENCES

Andersen, T. 2002. Correction of common lead in U– Pb analyses that do not report ²⁰⁴Pb. Chemical Geology, 192, pp.59–79. <u>https://doi.org/10.1016/S0009-</u>2541(02)00195-X

- Ball, F.D., Sullivan, R.M., and Peach, A.R. 1981. Carboniferous drilling project. New Brunswick Department of Natural Resources, Mineral Development Branch, Report of Investigations 18, 109 p.
- Barr, S.M., White, C.E., and Miller, B.V. 2002. The Kingston terrane, southern New Brunswick, Canada: Evidence for an Early Silurian volcanic arc. Geological Society of America, Bulletin, 114, pp. 964–982. <u>https://doi.org/10.1130/0016-7606(2002)114<0964:TKTSNB>2.0.</u> CO;2
- Barr, S.M., White, C.E., and Hamilton, M.A. 2007. Lower Coverdale and Gaytons: Middle Devonian and possibly older anorthosite-ferronorite, gabbro and quartz monzonite intrusions in southeastern New Brunswick. Atlantic Geology, 43, pp. 163–179. <u>https://doi.org/10.4138/5647</u>
- Beal, K.-L., Lentz, D.R., Hall, D.C., and Dunning, G. 2010. Mineralogical, geochronological, and geochemical characterization of Earyl Devonian aquamarine-bearing dykes of the Zealand Station beryl and molybdenite deposit, west central New Brunswick. Canadian Journal of Earth Sciences, 47, pp. 859–874. <u>https://doi.org/10.1139/E10-014</u>
- Bevier, M.L. 1990. Preliminary U–Pb geochronologic results for igneous and metamorphic rocks, New Brunswick. *In* Project Summaries for 1989, Fourteenth Annual Review of Activities. *Edited by* S.A. Abbott. New Brunswick Department of Natural Resources and Energy, Minerals and Energy Division, Information Circular 89-2 (Second Edition), pp. 208–212.
- Bevier, M.L. and Whalen, J.B. 1990a. Tectonic significance of Silurian magmatism in the Canadian Appalachians. Geology, 18, pp. 411–414. <u>https://doi. org/10.1130/0091-7613(1990)018<0411:TSOSMI>2.3.</u> <u>CO;2</u>
- Bevier, M.L. and Whalen, J.B. 1990b. U–Pb geochronology of Silurian granites, Miramichi Terrane, New Brunswick. *In* Radiogenic age and isotopic studies: Report 3. Geological Survey of Canada, Paper 89-2, pp. 93–100.
- Boynton, W.V. 1984. Cosmochemistry of the rare earth elements: meteorite studies. *In* Rare Earth Element Geochemistry. *Edited by* P. Henderson. Elsevier, Amsterdam, pp. 63-114. <u>https://doi.org/10.1016/B978-0-444-42148-7.50008-3</u>
- Bradley, D.C. 1982. Subsidence in late Paleozoic basins in the northern Appalachians. Tectonics, 1, pp.107–123. https://doi.org/10.1029/TC001i001p00107
- Chappell, B.W. and White, A.J.R. 1974. Two contrasting granite types. Pacific Geology, 8, pp. 173–174.
- Chappell, B.W, and White, A.J.R. 2001. Two contrasting granite types: 25 years later. Australian Journal of Earth Sciences, 48, pp.489–499. <u>https://doi.org/10.1046/j.1440-0952.2001.00882.x</u>
- Christiansen, E.H. and Keith, J.D. 1996. Trace-element systematics in silicic magmas: a metallogenic perspective. *In* Trace Element Geochemistry of Volcanic Rocks: Applications for Massive Sulfide Exploration. *Edited by* D.A.

Wyman. Geological Association of Canada, Short Course Notes 12, pp. 115–151.

- Davis, W.J., Chi, G., Castonguay, S., and McLeod, M. 2004. Temporal relationships between plutonism, metamorphism and gold mineralization in southwestern New Brunswick: U–Pb and ⁴⁰Ar-³⁹Ar geochronological constraints. Geological Survey of Canada, Current Research 2004-F2, 20 p. <u>https://doi.org/10.4095/215841</u>
- Debon, F. and Le Fort, P. 1983: A chemical-mineralogical classification of common plutonic rocks and associations. Transactions of Royal Society of Edinburgh, Earth Sciences 73, pp. 135–149. <u>https://doi.org/10.1017/</u> <u>S0263593300010117</u>
- Fyffe, L.R. 2001. Stratigraphy and geochemistry of the Ordovician volcanic rocks of the Eel River area, west-central New Brunswick. Atlantic Geology, 37, pp. 81–101. <u>https://doi.org/10.4138/1973</u>
- Fyffe, L.R. and Barr, S.M. 1986. Petrochemistry and tectonic significance of Carboniferous volcanic rocks in New Brunswick. Canadian Journal of Earth Sciences, 23, pp. 1243–1256. <u>https://doi.org/10.1139/e86-121</u>
- Fyffe, L.R., Pickerill, R.K., and Stringer, P. 1999. Stratigraphy, sedimentology and structure of the Oak Bay and Waweig formations, Mascarene Basin: implications for the paleotectonic evolution of southwestern New Brunswick. Atlantic Geology, 35, pp. 59–84. <u>https://doi. org/10.4138/2024</u>
- Fyffe, L.R., Barr, S.M., Johnson, S.C., McLeod, M.J., McNicoll, V.J., Valverde-Vaquero, P., van Staal, C.R., and White, C.E. 2009. Detrital zircon ages from Neoproterozoic and Early Paleozoic conglomerate and sandstone units of New Brunswick and coastal Maine: implications for the tectonic evolution of Ganderia. Atlantic Geology, 45, pp. 110–144. <u>https://doi.org/10.4138/atlgeol.2009.006</u>
- Fyffe, L.R., Johnson, S.C., and van Staal, C.R. 2011. A review of Proterozoic to Early Paleozoic lithotectonic terranes in the northeastern Appalachian orogen of New Brunswick, Canada, and their tectonic evolution during Penobscot, Taconic, Salinic, and Acadian orogensis. Atlantic Geology, 47, p. 211–248. <u>https://doi.org/10.4138/atlgeol.2011.010</u>
- Gibling, M.R., Culshaw, N., Rygel, M.C., and Pascucci, V., 2008. The Maritimes Basin of Atlantic Canada: Basin creation and destruction in the collisional zone of Pangea, *In* Sedimentary basins of the world, Volume 5. *Edited by* K.L. Hsü. Amsterdam, Elsevier Science, p. 211–244.
- Gray, T.R., Dostal, J., McLeod, M., Keppie, D., and Zhang, Y. 2010. Geochemistry of Carboniferous peralkaline felsic volcanic rocks, central New Brunswick, Canada: examination of uranium potential. Atlantic Geology, 46, pp. 173–184. <u>https://doi.org/10.4138/atlgeol.2010.010</u>
- Gussow, W.C. 1953. Carboniferous stratigraphy and structural geology of New Brunswick, Canada. American Association of Petroleum Geologists, Bulletin 37, no. 7, pp. 1713–1816.
- Hamilton, J.B. 1962. Salisbury map-area (west half), New Brunswick. New Brunswick Department of Lands and

Mines, Mines Branch, Geological Notes Series, PM 60-5, 15 p.

- Hildebrand, R.S. and Whalen, J.B. 2015. Arc and slab-failure magmatism in Cordilleran batholiths II – The Cretaceous Peninsular Ranges Batholith of Southern and Baja California. *In* Stirring The Pot, A Celebration of the Career of Paul F. Hoffman. *Edited by* J.B. Murphy, R.S. Hildebrand, and G.P. Halverson. Geoscience Canada Reprint Series, 11: 239–267.
- Johnson, S.C. and St. Peter, C.J. 2008. Geology of the Canaan River area (NTS 21I/03d), Kings and Queens counties, New Brunswick. New Brunswick Department of Natural Resources, Minerals, Policy and Planning Division, Plate 2008-181, scale 1:20 000.
- Kiss, F., Potvin, J. and Coyle, M. 2004a. Shaded magnetic first vertical derivative, Chipman New Brunswick (21I/04). Geological Survey of Canada, Open File 4651, New Brunswick Department of Natural Resources, Minerals, Policy and Planning Division, Plate 2004-11A, scale 1:50 000.
- Kiss, F., Potvin, J. and Coyle, M. 2004b. Shaded magnetic first vertical derivative, Salisbury, New Brunswick (21I/03). Geological Survey of Canada, Open File 4650, New Brunswick Department of Natural Resources, Minerals, Policy and Planning Division, Plate 2004-10A, scale 1:50 000.
- Kiss, F., Potvin, J. and Coyle, M. 2004c. Shaded magnetic first vertical derivative, Codys New Brunswick (21H/13). Geological Survey of Canada, Open File 4648, New Brunswick Department of Natural Resources, Minerals, Policy and Planning Division, Plate 2004-8A, scale 1:50 000.
- Le Maitre, R.W., Bateman, P., Dudek, A.J. and Keller, M.J. 1989. A Classification of Igneous Rocks and Glossary of Terms, Blackwell, Oxford, 193 p.
- Lentz, D.L., Thorne, K., and Yang, X. 2002. Preliminary analysis of the controls on the various episodes of gold mineralization at the Lake George antimony deposit, New Brunswick. *In* Current Research 2001. *Edited by* B.M.W. Carroll. Department of Natural Resources and Energy; Minerals, Policy and Planning Division, Mineral Resource Report 2002-4, pp. 55–79.
- Lentz, C.P.E., McFarlane, C.R.M., Thorne, K.G., and Archibald, D.A. 2016. The Lake George polymetallic vein systems: new geochronologic results of various magmatic and hydrothermal events. *In* Abstracts 2016: Exploration, Mining and Petroleum New Brunswick. *Edited by* E.A. Keith. New Brunswick Department of Energy and Resource Development, Geoscience Report 2016-3, p. 18.
- Leonard, P.R.R, Lentz, D.R., and Poujol, M. 2006. Petrology, geochemistry, and U–Pb (zircon) age of the quartz-feldspar porphyry dyke at the Lake George antimony mine, New Brunswick: implications for origin, emplacement process, and mineralization. Atlantic Geology, 42, pp. 13–29. https://doi.org/10.4138/2153
- Ludwig, K.R. 2003. Isoplot 3.75: A Geochronological Toolkit for Microsoft Excel; Berkeley Geochronological Cen-

ter. URL <<u>http://www.bgc.org/isoplot_etc/isoplot/Iso-plot3_75files.zip</u>> 23 June 2018

- Ludwig, K.R. 2012. Isoplot 4.15: A Geochronological Toolkit for Microsoft Excel. Berkeley Geochronological Center. URL <<u>http://www.bgc.org/isoplot_etc/isoplot/Iso-</u> <u>plot4_15files.zip</u>> 23 June 2018
- Lutes, G.G. 1987. Geology and geochemistry of the Pokiok Batholith, southwestern New Brunswick. New Brunswick Department of Natural Resources and Energy, Minerals and Energy Division, Report of Investigation 22, 41 p.
- Maniar, P.D. and Piccoli, P.M. 1989. Tectonic discrimination of granitoids. Geological Society of America Bulletin 101, 635–643. <u>https://doi.org/10.1130/0016-7606(1989)101<0635:TDOG>2.3.</u> <u>CO;2</u>
- McCutcheon, S.R., Lutes, G.G., Gauthier, G., and Brooks, C. 1981. The Pokiok batholith - a contaminated Acadian intrusion with an anomalous Rb-Sr age. Canadian Journal of Earth Sciences, 18, pp. 910–918. <u>https://doi. org/10.1139/e81-087</u>
- McFarlane, C.R.M. and Luo, Y. 2012. U–Pb Geochronology Using 193 nm Excimer LA-ICP-MS Optimized for *In Situ* Accessory Mineral Dating in Thin Sections. Geoscience Canada, 39, pp. 158–172.
- McLeod, M.J. 1990. Geology, geochemistry and related mineral deposits of the Saint George Batholith; Charlotte, Queens and Kings counties, New Brunswick. New Brunswick Department of Natural Resources and Energy, Mineral Resources, Mineral Resource Report 5, 169 p.
- McLeod, M.J., Johnson, S.C., and Krogh, T.E. 2003. Archived U–Pb (zircon) dates from southern New Brunswick. Atlantic Geology, 39, pp. 209–225. <u>https://doi. org/10.4138/1182</u>
- Miller, B.V., Barr, S.M., Tesfai, F., and White, C.E. 2018. Tonian Fe-Ti-P ferronorite and alkali anorthosite in the northern Appalachian orogen, southern New Brunswick, Canada: Amazonian basement in Ganderia? Precambrian Research, 313, pp. 77–88. <u>https://doi.org/10.1016/j.</u> <u>precamres.2018.08.006</u>
- Mohammadi, N., Fyffe, L., McFarlane, C.R.M., Thorne, K.G., Lentz, D.R., Charnley, B., Branscombe, L., and Butler, S. 2017. Geological relationships and laser ablation ICP-MS U–Pb geochronology of the Saint George Batholith, southwestern New Brunswick, Canada: implications for its tectonomagmatic evolution. Atlantic Geology, 53, pp. 207–240. <u>https://doi.org/10.4138/atlgeol.2017.008</u>
- Paton, C., Hellstrom, J.C., Paul, B., Woodhead, J.D., and Hergt, J.M. 2011. Iolite: Freeware for the visualisation and processing of mass spectrometric data. Journal of Analytical Atomic Spectrometry, 26, pp. 2508–2518. <u>https://doi. org/10.1039/c1ja10172b</u>
- Pearce, J.A. 1996. Sources and settings of granitic rocks. Episodes, 19, pp. 120–125.
- Pearce, J.A., Harris, N.B.W., and Tindle, A.G. 1984. Trace Element Discrimination Diagrams for the Tectonic Interpretation of Granitic Rocks. Journal of Petrology, 25, pp. 956–983. <u>https://doi.org/10.1093/petrology/25.4.956</u>

- Petrus, J.A. and Kamber, B.S. 2012. VizualAge: A Novel Approach to Laser Ablation ICP MS U Pb Geochronology Data Reduction. Geostandards and Geoanalytical Research, 36, pp.247–270. <u>https://doi.org/10.1111/j.1751-908X.2012.00158.x</u>
- Poole, W.H. 1967. Tectonic evolution of the Appalachian region of Canada. *In* Geology of the Atlantic Region. *Edited by* E.R.W. Neale and H. Williams. Geological Association of Canada, Special Paper 4, pp. 9–51.
- Roliff, W.A. 1962. The Maritimes Carboniferous basin of eastern Canada. Geological Association of Canada, Proceedings, 14, pp. 21–41.
- Samson, S.D., Barr, S.M., and White, C.E. 2000. Nd isotopic characteristics of terranes within the Avalon Zone, southern New Brunswick. Canadian Journal of Earth Science, 37, pp. 1039–1052. <u>https://doi.org/10.1139/e00-015</u>
- Seal, R.R., Clark, A.H., and Morrissy, C.J. 1985. Lake George southwestern New Brunswick: a Silurian, multi-stage, polymetallic (Sb-W-Mo-Au-base metal) hydrothermal centre. *In* Recent Advances in the Geology of Granite-Related Mineral Deposits. *Edited by* R.P. Taylor and D.F. Strong. Canadian Institute of Mining and Metallurgy Conference on Granite-Related Mineral Deposits, Special Volume 39, pp. 252–264.
- St. Peter, C.J. and Fyffe, L.R. 1990. Structural trends and basement rock subdivisions in the western Gulf of St. Lawrence: Discussion. Atlantic Geology, 26, pp. 277–280. <u>https://doi.org/10.4138/1710</u>
- St. Peter, C.J. and Johnson, S.C. 2006. Geology of the Ridge Brook/Havelock area (NTS 21I/03c), Westmorland, Kings and Queens counties, New Brunswick. New Brunswick Department of Natural Resources, Minerals, Policy and Planning Division, Plate 2006-25, scale 1:20 000.
- St. Peter, C.J. and Johnson, S.C. 2008. Geology of the Redbank area (NTS 21I/04f), Queens County, New Brunswick. New Brunswick Department of Natural Resources, Minerals, Policy and Planning Division, Plate 2008-183, scale 1:20 000.
- St. Peter, C.J. and Johnson, S.C. 2009. Stratigraphy and structural history of the late Paleozoic Maritimes Basin in southeastern New Brunswick, Canada. New Brunswick Department of Natural Resources; Minerals, Policy and Planning Division, Memoir 3, 348 p.
- Sun, W. and McDonough, W.F. 1989. Chemical and isotopic systematics of oceanic basalts: Implications for mantle composition and processes. Geological Society London Special Publications 42, pp. 313–345. <u>https://doi. org/10.1144/GSL.SP.1989.042.01.19</u>
- Tesfai, F.G. 2011. Petrology and Ti-P-V potential of the Lower Coverdale plutonic suite, southeastern New Brunswick, Canada. Unpublished M.Sc thesis, Acadia University, Wolfville Nova Scotia, 234 p.
- Thomas, M.D. and Kiss, F. 2005. Geological Interpretation of the Marrtown Aeromagnetic Survey, southeastern New Brunswick. Geological Survey of Canada, Open File 4953. New Brunswick Department of Natural Resources, Minerals Policy and Planning Division, Plate 2005-21E,

scale 1:125 000.

- Thorne, K.G. 2005. Controls on mineralization at the Main Zone of the Clarence Stream gold deposit, southwestern New Brunswick. Unpublished Ph.D. thesis, University of New Brunswick, Fredericton, New Brunswick, 403 p.
- Thorne, K.G. and McLeod, M.J. 2003. Gold deposits associated with felsic intrusions in southwestern New Brunswick-Field Guidebook. New Brunswick Department of Natural Resources, Minerals, Policy and Planning Division, Open File 2003-4, 83 p.
- van Staal, C.R. and Barr, S.M. 2012. Lithospheric architecture and tectonic evolution of the Canadian Appalachians. *In* Tectonic styles in Canada revisited: the Lithoprobe perspective. *Edited by* J. A. Percival, F.A. Cook, and R. M. Clowes. Geological Association of Canada, Special Paper 49, p. 41–95.
- van Staal, C.R. and Fyffe, L. R. 1991. Dunnage and Gander zones, New Brunswick: Canadian Appalachian Region. New Brunswick Department of Natural Resources and Energy, Mineral Resources, Geoscience Report 91-2, 39 p.
- van Staal, Wilson, R.A., Rogers, N., Fyffe, L.R., Langton, J.P., McCutcheon, S.R., McNicoll, V., and Ravenhurst, C.E. 2003. Geology and tectonic history of the Bathurst Supergroup, Bathurst Mining Camp, and its relationship to coeval rocks in southwestern New Brunswick and adjacent Maine - a synthesis. Economic Geology Monograph 11, pp. 37–60.
- van Staal, C.R., Whalen, J.B., Valverde-Vaquero, P., Zagorevski, A., and Rogers, N. 2009. Pre-Carboniferous, episodic accretion-related, orogenesis along the Laurentian margin of the northern Appalachians. *In* Ancient Orogens and Modern Analogues. *Edited by* J.B. Murphy, J.D. Keppie, and A.J. Hynes. Geological Society, London, Special Publication, 327, pp. 271–316.
- Venugopal, D.V. 1979. Geology of Debec Junction-Gibson Millstream-Temperance Vale-Meductic region, map-areas G-21, H-21, I-21, and H-22 (Parts of 21 J/3, 21 J/4, 21 G/13, 21 G/14). New Brunswick Department of Natural Resources, Mineral Resources Branch, Map Report, 79-5, 36 p.
- Waldron, J.W.F., Barr, S.M., Park, A., and White, C.E. 2015. Late Paleozoic strike-slip reconfiguration of the northern Appalachians. Tectonics, 34, 1661–1684. <u>https://doi. org/10.1002/2015TC003882</u>
- Whalen, J.B. 1986. A-type granites in New Brunswick. Geological Survey of Canada, Current Research, Part A. Paper 86-1A, pp. 297–300.
- Whalen, J.B. 1993. Geology, petrography and geochemistry of Appalachian granites in New Brunswick and Gaspésie, Québec. Geological Survey of Canada, Bulletin 436, 124 p. <u>https://doi.org/10.4095/183907</u>
- Whalen, J.B., Currie, K.L., and Chappell, B.W. 1987. A-type granites: geochemical characteristics, discrimination, and petrogenesis. Contributions to Mineralogy and Petrology, 95, 407–419. <u>https://doi.org/10.1007/BF00402202</u>
- Whalen, J.B., Jenner, G.A. Currie, K.L., Barr, S.M., Longstaffe, F.J., and Hegner, E. 1994. Geochemical and isotopic

characteristics of granitoids of the Avalon Zone, southern New Brunswick: possible evidence for repeated delamination events. Journal of Geology, 102, pp. 269–282. https://doi.org/10.1086/629670

- Whalen, J.B., Fyffe, L.R., Longstaffe, F.J., and Jenner, G.A. 1996. The position and nature of the Gander-Avalon boundary, southern New Brunswick, based on geochemical and isotopic data from granitoid rocks. Canadian Journal of Earth Sciences, 33, pp. 129–139. <u>https://doi.org/10.1139/e96-013</u>
- Whalen, J. B., McNicoll, V. J., van Staal, C. R., Lissenberg, C. J., Longstaffe, F. J., Jenner, G.A., and van Breemen, O. 2006. Spatial, temporal and geochemical characteristics of Silurian collision-zone magmatism: An example of a rapidly evolving magmatic system related to slab breakoff. Lithos, 89, pp. 377–404. <u>https://doi.org/10.1016/j.lithos.2005.12.011</u>
- White, C.E. 1996. Geology, geochronology, and tectonic evolution of the Brookville Terrane, southern New Brunswick. Unpublished Ph.D. thesis, Dalhousie University, Halifax, Nova Scotia, 513 p.

- White, C.E., Barr, S.M., Reynolds, P.H., Grace, E., and Mc-Mullin, D. 2006. The Pocologan Metamorphic Suite: High pressure metamorphism in a Silurian accretionary complex in the Avalon Zone of southern New Brunswick. The Canadian Mineralogist, 44, pp. 905–927. <u>https://doi.org/10.2113/gscanmin.44.4.905</u>
- Wilson, R.A. and Kamo, S.L. 2016. Geochronology and lithogeochemistry of granitoid rocks from the central part of the Central plutonic belt, New Brunswick, Canada: implications for Sn-W-Mo exploration Atlantic Geology, 52, pp. 125–167. <u>https://doi.org/10.4138/atlgeol.2016.007</u>
- Yang, X., Lentz, D.R., Hall, D.C., and Chi, G. 2002. Petrology of the Lake George granodiorite stock, New Brunswick: implications for crystallization conditions, volatile exsolution and W-Mo-Au-Sb mineralization. Geological Survey of Canada, Current Research, 2002-E14, 12p.
- Yang, X., Lentz, D.R., Chi, G., and Thorne, K.G. 2008. Geochemical characteristics of gold-related granitoids in southwestern New Brunswick, Canada. Lithos, 104, pp. 355–377. <u>https://doi.org/10.1016/j.lithos.2008.01.002</u>

Editorial responsibility: David P. West, Jr.

| | | | | | | | | | | Iso | Isotopic ratios | S | | | | Ű | Calculated ages | ages | | | |
|-------------|------------|-------------------|------------|----------------------------|-----|--------|-----------------------|--|--------|--|-----------------|---------|---|--------|---|------|--|------|--|-----|----------|
| Sample | U (ppm) | Th (ppm) | Th/U | ²⁰⁴ Pb (cps) | 2σ | %Pb* | Pb- C ¹ | ²⁰⁷ Pb/ ²³⁵ U | 2σ | ²⁰⁶ Pb/ ²³⁸ U | 2σ | Р | ²⁰⁷ Pb/ ²⁰⁶ Pb | 2σ | ²⁰⁷ Pb/ ²⁰⁶ Pb | 2σ | ²⁰⁷ Pb/ ²³⁵ U | 2σ | ²⁰⁶ Pb/ ²³⁸ U | 2σ | % con |
| 07SJ-080-1 | 744 | 77.60 0. | 0.10430108 | 16.1 | 8.9 | 99.542 | - | 0.5295 | 0.0092 | 0.06542 | 0.00085 | 0.43860 | 0.05819 | 0.0011 | 536.9 | 41.4 | 431.7 | 6.1 | 408.5 | 5.1 | 94.6 |
| 07SJ-080-10 | 1016 | 161.10 0.15856299 | 15856299 | 2.6 | 9.6 | 99.885 | 1 | 0.5048 | 0.0070 | 0.06572 | 0.00088 | 0.50866 | 0.05586 | 0.0009 | 446.8 | 35.8 | 414.8 | 4.7 | 410.3 | 5.3 | 98.9 |
| 07SJ-080-11 | 1445 | 210.30 0. | 0.14553633 | 4.9 | 9.6 | 99.932 | - | 0.4906 | 0.0071 | 0.06447 | 0.00082 | 0.54489 | 0.05535 | 0.0009 | 426.4 | 36.3 | 405.2 | 4.8 | 402.8 | 4.9 | 99.4 |
| 07SJ-080-12 | 1040.6 | 117.77 0. | 0.11317509 | -1.7 | 9.3 | 99.802 | 1 | 0.5017 | 0.0086 | 0.06443 | 0.00079 | 0.30281 | 0.05648 | 0.0010 | 471.3 | 39.2 | 412.7 | 5.5 | 402.5 | 4.8 | 97.5 |
| 07SJ-080-13 | 1194 | 192.60 0. | 0.16130653 | 8.8 | 9.7 | 99.856 | - | 0.5095 | 0.0074 | 0.06596 | 0.00085 | 0.37439 | 0.05614 | 0.0009 | 457.9 | 37.1 | 418 | 5.0 | 411.8 | 5.1 | 98.5 |
| 07SJ-080-14 | 1401 | 165.80 0. | 0.11834404 | 21 | 10 | 99.633 | - | 0.5285 | 0.0079 | 0.06643 | 0.00079 | 0.33405 | 0.05793 | 0.0010 | 527.1 | 37.8 | 430.6 | 5.2 | 414.6 | 4.8 | 96.3 |
| 07SJ-080-15 | 888 | 122.00 0. | 0.13738739 | 5 | 11 | 99.667 | 1 | 0.5167 | 0.0092 | 0.06513 | 0.00080 | 0.18297 | 0.05757 | 0.0012 | 513.4 | 45.8 | 423.3 | 6.1 | 406.7 | 4.9 | 96.1 |
| 07SJ-080-16 | 2813 | 1783.0 0. | 0.63384287 | 63 | 10 | 99.585 | 1 | 0.5055 | 0.0066 | 0.06317 | 0.00078 | 0.5037 | 0.05792 | 0.0009 | 526.7 | 33.7 | 415.6 | 4.4 | 394.8 | 4.7 | 95.0 |
| 07SJ-080-17 | 1062 | 170.90 0. | 0.16092279 | 21.1 | 9.9 | 99.738 | 1 | 0.5125 | 0.0079 | 0.06539 | 0.00080 | 0.32891 | 0.05716 | 0.0010 | 497.7 | 38.5 | 420.4 | 5.2 | 408.3 | 4.8 | 97.1 |
| 07SJ-080-18 | 1198 | 176.20 0.14707846 | 14707846 | 24 | 16 | 99.849 | - | 0.5066 | 0.0085 | 0.06650 | 0.00120 | 0.68785 | 0.05616 | 0.0009 | 458.7 | 35.9 | 417.1 | 5.8 | 415.2 | 7.6 | 99.5 |
| 07SJ-080-19 | 541 | 168.10 0. | 0.31072089 | -2.4 | 8.9 | 99.796 | | 0.5308 | 0.0100 | 0.06836 | 0.00087 | 0.32079 | 0.05638 | 0.0012 | 467.4 | 47.1 | 432.6 | 6.6 | 426.3 | 5.3 | 98.5 |
| 07SJ-080-2 | 704 | 125.80 0. | 0.17869318 | 15 | 11 | 99.843 | - | 0.5019 | 0.0085 | 0.06525 | 0.00081 | 0.23305 | 0.05559 | 0.0011 | 436.0 | 44.1 | 413.8 | 5.8 | 407.5 | 4.9 | 98.5 |
| 07SJ-080-20 | 454 | 129.40 0. | 0.28502203 | 10 | 10 | 99.666 | - | 0.5337 | 0.0100 | 0.06652 | 0.00088 | 0.33264 | 0.05778 | 0.0012 | 521.4 | 45.6 | 434.6 | 6.7 | 415.1 | 5.3 | 95.5 |
| 07SJ-080-21 | 919 | 256.00 0. | 0.27856366 | 41 | 13 | 99.190 | 1 | 0.5659 | 0.0093 | 0.06682 | 0.00088 | 0.06819 | 0.06123 | 0.0013 | 647.3 | 45.6 | 455.1 | 6.0 | 417.0 | 5.3 | 91.6 |
| 07SJ-080-22 | 1580 | 260.00 0. | 0.16455696 | 34 | 13 | 99.492 | 1 | 0.4980 | 0.0075 | 0.06217 | 0.00097 | 0.63952 | 0.05844 | 0.001 | 546.3 | 35.5 | 410.2 | 5.1 | 388.8 | 5.9 | 94.8 |
| 07SJ-080-23 | 1363 | 156.00 0. | 0.11445341 | 26 | 11 | 99.672 | 1 | 0.5372 | 0.0076 | 0.06761 | 0.00082 | 0.50388 | 0.05768 | 0.001 | 517.6 | 36.9 | 436.4 | 4.9 | 421.7 | 4.9 | 96.6 |
| 07SJ-080-24 | 857 | 119.60 0. | 0.13955659 | 19 | 10 | 99.832 | - | 0.5035 | 0.0089 | 0.06540 | 0.00100 | 0.39507 | 0.05597 | 0.0011 | 451.2 | 43.6 | 413.7 | 6.0 | 408.4 | 6.0 | 98.7 |
| 07SJ-080-25 | 670 | 103.90 0.15507463 | .15507463 | 38 | 12 | 99.140 | 1 | 0.5866 | 0.0110 | 0.06845 | 0.00090 | 0.29279 | 0.06210 | 0.0013 | 677.6 | 44.7 | 468.2 | 7.2 | 426.8 | 5.4 | 91.2 |
| 07SJ-080-26 | 729 | 60.80 0. | 0.08340192 | 4 | 11 | 906.66 | 1 | 0.5490 | 0.0120 | 0.07160 | 0.00130 | 0.63505 | 0.05579 | 0.0010 | 444.0 | 39.9 | 443.8 | 7.5 | 445.9 | 7.7 | 100.5 |
| 07SJ-080-27 | 1954 | 970.00 | 0.4964176 | 75 | 10 | 99.241 | 1 | 0.5167 | 0.0077 | 0.06192 | 0.00077 | 0.10604 | 0.06009 | 0.0011 | 606.8 | 39.6 | 423.3 | 5.0 | 387.3 | 4.7 | 91.5 |
| 07SJ-080-29 | 1148 | 214.00 0. | 0.18641115 | 8 | 11 | 99.958 | 1 | 0.4973 | 0.0082 | 0.06548 | 0.00081 | 0.12469 | 0.05468 | 0.0011 | 399.2 | 45.1 | 410.2 | 5.6 | 408.8 | 4.9 | 99.7 |
| 07SJ-080-3 | 1836 | 197.00 0. | 0.10729847 | 58 | 11 | 99.549 | 1 | 0.5376 | 0.0072 | 0.06638 | 0.00084 | 0.27825 | 0.05852 | 0.001 | 549.3 | 36.2 | 436.7 | 4.7 | 414.3 | 5.1 | 94.9 |
| 07SJ-080-30 | 710 | 127.30 0. | 0.17929577 | 11.9 | 9.6 | 99.901 | 1 | 0.5174 | 0.0110 | 0.06784 | 0.00095 | 0.60771 | 0.05512 | 0.0011 | 417.1 | 44.6 | 422.9 | 7.1 | 423.1 | 5.7 | 100.0 |
| 07SJ-080-31 | 766 | 68.10 0. | 0.08890339 | -2.2 | 8.9 | 99.980 | 1 | 0.5255 | 0.0094 | 0.07047 | 0.00097 | 0.52545 | 0.05418 | 0.0010 | 378.5 | 41.5 | 429.0 | 6.3 | 439.0 | 5.8 | 102.3 |
| 07SJ-080-32 | 1406 | 183.70 0. | 0.13065434 | 74 | 15 | 98.933 | 1 | 0.5657 | 0.0097 | 0.06477 | 0.00080 | 0.4601 | 0.06305 | 0.0012 | 709.9 | 40.5 | 455.1 | 6.2 | 404.6 | 4.8 | 88.9 |
| 07SJ-080-33 | 910 | 116.20 0. | 0.12769231 | 8 | 10 | 908.66 | 1 | 0.5339 | 0.0087 | 0.06804 | 0.00096 | 0.40259 | 0.05671 | 0.0010 | 480.3 | 39.0 | 435.1 | 5.9 | 424.3 | 5.8 | 97.5 |
| 07SJ-080-34 | 1145 | 152.40 | 0.133100 | 5.5 | 9.1 | 99.964 | - | 0.4925 | 0.0077 | 0.06548 | 0.00086 | 0.53926 | 0.05436 | 0.0009 | 386.0 | 38.4 | 406.9 | 5.1 | 408.8 | 5.2 | 100.5 |
| 07SJ-080-35 | 378 | 156.10 0. | 0.41296296 | \sim | 10 | 99.868 | - | 0.5120 | 0.0110 | 0.06706 | 0.00090 | 0.07041 | 0.05550 | 0.0014 | 432.4 | 56.2 | 421.8 | 7.5 | 418.4 | 5.4 | 99.2 |
| 07SJ-080-36 | 405.8 | 193.10 | 0.475850 | 16 | 11 | 99.730 | 1 | 0.5270 | 0.0100 | 0.06667 | 0.00089 | 0.22531 | 0.05709 | 0.0012 | 495.0 | 46.3 | 429.3 | 6.9 | 416.1 | 5.4 | 96.9 |
| 07SJ-080-37 | 1208 | 149.50 0. | 0.12375828 | -3.6 | 8.9 | 99.911 | 1 | 0.4926 | 0.0072 | 0.06469 | 0.00078 | 0.27845 | 0.05476 | 0.001 | 402.4 | 38.9 | 406.5 | 4.9 | 404.0 | 4.7 | 99.4 |
| 07SJ-080-4 | 2008 | 372.00 0. | 0.18525896 | 46 | 11 | 99.438 | 1 | 0.4704 | 0.0070 | 0.05852 | 0.00071 | 0.48858 | 0.05805 | 0.001 | 531.6 | 35.8 | 391.7 | 4.9 | 366.6 | 4.3 | 93.6 |
| 07SJ-080-5 | 1327 | 283.00 | 0.213263 | 37 | 12 | 99.389 | 1 | 0.5196 | 0.0085 | 0.06351 | 0.00082 | 0.73633 | 0.05922 | 0.0010 | 575.2 | 36.7 | 424.7 | 5.7 | 396.9 | 5.0 | 93.5 |
| 07SJ-080-6 | 886 | 170.00 0. | 0.19187359 | 23 | 11 | 99.675 | 1 | 0.5205 | 0.0088 | 0.06576 | 0.00082 | 0.24499 | 0.05704 | 0.0011 | 493.1 | 42.5 | 425.3 | 5.9 | 410.6 | 5.0 | 96.5 |
| | | | | | | | | | | | | | | | | | | | | | |

| Turbe U Th T | | | | | | | | | | | Isc | Isotopic ratios | SC | | | | C | Calculated ages | ages | | | |
|---|--------------------------|--------------|-------------|--------------------------|----------------------------|----------------|------------------|-----------------------|--|--------|--|--------------------|--------------------|---|------------------|---|--------------|--|------------|--|------------|--------------|
| 64 235.00 0.5469068 56 1 0.5410 0.0003 511.1 38.0 473.7 54 438.7 7.5 411.9 5.5 40.8 50 0.0003 511.1 38.0 417.9 5.5 40.8 5.0 0.0085 0.0095 0.0055 0.0015 0.011 38.4 10.9 11.9 10.9 12 10.9 12 10.9 12 10.9 12 10.9 12 10.9 12 10.9 10.9 10.9 10.9 12 10.9 12 10.9 12 10.9 12 10.9 12 10.9 12 12 12 12 12 </th <th>Sample</th> <th></th> <th>Th (ppm)</th> <th></th> <th>²⁰⁴Pb (cps)</th> <th>2σ</th> <th></th> <th>Pb- C¹</th> <th>²⁰⁷Pb/ ²³⁵U</th> <th>2σ</th> <th>²⁰⁶Pb/ ²³⁸U</th> <th>2σ</th> <th>β</th> <th>²⁰⁷Pb/ ²⁰⁶Pb</th> <th>2σ</th> <th>²⁰⁷Pb/ ²⁰⁶Pb</th> <th>2σ</th> <th>²⁰⁷Pb/ ²³⁵U</th> <th>2σ</th> <th>²⁰⁶pb/ ²³⁸U</th> <th>2σ</th> <th>% con</th> | Sample | | Th (ppm) | | ²⁰⁴ Pb (cps) | 2σ | | Pb- C ¹ | ²⁰⁷ Pb/ ²³⁵ U | 2σ | ²⁰⁶ Pb/ ²³⁸ U | 2σ | β | ²⁰⁷ Pb/ ²⁰⁶ Pb | 2σ | ²⁰⁷ Pb/ ²⁰⁶ Pb | 2σ | ²⁰⁷ Pb/ ²³⁵ U | 2σ | ²⁰⁶ pb/ ²³⁸ U | 2σ | % con |
| 1347 1300 0100 5111 380 41.0 5 44.0 5 5 41.0 5 5 5 | 07SJ-080-7 | 644 | 235.00 | 0.36490683 | 36 | 10 | 99.320 | | 0.5410 | 0.0110 | 0.06632 | 0.00096 | 0.41816 | 0.06011 | 0.0013 | 607.5 | 46.8 | 438.7 | 7.5 | 413.9 | 5.8 | 94.3 |
| 38.1 11.7.60 0.4074714 1 4.0.013 0.40457146 17 10 0.4067 0.0015 0.0015 0.0015 0.0015 10.0144 10.0446 12. 117.11 22 58.85 1 99.933 1 1.947 0.030 0.187510 0.0023 0.19319 0.0015 10.0144 109.905 110 10946 12 202 58.85 17.80 0.23393 0.187510 0.0023 0.18824 0.0015 10.0144 109.9459 110 10946 12 2355 17.780 0.23790246 1 1.947 0.030 0.18824 0.0023 0.34511 0.0014 100 100 10 100 10 10954 12 2355 17.58 0.334641 1 1.99994 1 1.955 0.023 0.38241 0.0753 10 109954 12 100954 12 100954 12 100954 12 100164 10 100 1 | 07SJ-080-8 07SI-080-9 | 1547 1429 | | 0.11040724 0.08530441 | 27 24 | 10 | 99.617 99.691 | | 0.5095 0.5434 | 0.0082 | 0.06431 0.06813 | 0.00082 0.00082 | 0.36611 0.19652 | 0.05772 | 0.0010 0.0010 | 519.1 511.1 | 38.0 38.2 | 417.9 441.0 | 5.5 5.2 | 401.8 424.9 | 5.0 | 96.1 96.3 |
| Alterials Alterials <t< td=""><td>07SJ-080-28</td><td></td><td>117.80</td><td>0.40747146</td><td>11</td><td>10</td><td>100.13</td><td>+ +</td><td>0.0668</td><td>0.0042</td><td>0.01035</td><td>0.00019</td><td>0.08288</td><td>0.0458</td><td>0.003</td><td></td><td><u>158.3</u></td><td>65.4</td><td>4.0</td><td>66.4</td><td><u>1.2</u></td><td>101.5</td></t<> | 07SJ-080-28 | | 117.80 | 0.40747146 | 11 | 1 0 | 100.13 | + + | 0.0668 | 0.0042 | 0.01035 | 0.00019 | 0.08288 | 0.0458 | 0.003 | | <u>158.3</u> | 65.4 | 4.0 | 66.4 | <u>1.2</u> | 101.5 |
| 202 5x35 0.2386(13) 5 11 99,865 1 1.947 0.0300 0.18510 0.0073 0.14410 0.063 0.163 0.044 110.04 110.04 110.04 110.04 110.04 110.04 100.05 13 2855 177.80 0.42376708 1.8 9 99333 1 1956 0.0026 0.18586 0.0022 0.18586 0.0023 0.18546 0.0012 11033 31.1 10035 31.1 10035 31.1 10035 31.1 10035 31.1 10035 31.1 10035 11.0 10035 11.0 10035 11.0 10035 11.0 10035 11.0 10035 11.0 10035 11.0 10035 11.0 10035 11.0 10035 11.0 10035 11.0 10035 11.0 10035 11.0 10035 11.0 10035 11.0 10035 11.0 10035 11.0 10035 11.0 10035 11.0 <td< td=""><td>Reference M</td><td>laterials</td><td></td><td></td><td></td><td></td><td></td><td></td><td></td><td></td><td></td><td></td><td></td><td></td><td></td><td></td><td></td><td></td><td></td><td></td><td></td><td></td></td<> | Reference M | laterials | | | | | | | | | | | | | | | | | | | | |
| 160 7.05 0.43894102 159 9.05 1 1.966 0.033 0.18736 0.00753 0.0015 1100.3 3.4 1103.4 10 1106.4 13 2555 17.3 0.5276705 10 1 19946 0.0300 118854 0.0022 0.38846 0.07531 0.0012 10948 31.6 10977 11.0 1093 13 3555 14110 0.57802263 10 1 99949 1 1955 0.0300 0.118824 0.0023 0.32811 0.0763 0.0013 11033 56 10097 11.0 1093 13 2752 16660 0.0537791 14 1 1957 0.023 0.18410 0.0075 0.0013 1103 46 11003 32 1103 36 1003 13 10033 34 1003 34 1003 34 1003 34 10103 31 1003 31 1003 34 10103 <td< td=""><td>FC-1 - 1</td><td>202</td><td></td><td>0.28886139</td><td>5</td><td>11</td><td>99.863</td><td>-</td><td>1.947</td><td>0.0300</td><td>0.18510</td><td>0.0023</td><td>0.24450</td><td>0.07615</td><td>0.0014</td><td>1099.0</td><td>36.8</td><td>1098.5</td><td>11.0</td><td>1094.6</td><td>12</td><td>9.66</td></td<> | FC-1 - 1 | 202 | | 0.28886139 | 5 | 11 | 99.863 | - | 1.947 | 0.0300 | 0.18510 | 0.0023 | 0.24450 | 0.07615 | 0.0014 | 1099.0 | 36.8 | 1098.5 | 11.0 | 1094.6 | 12 | 9.66 |
| 429 304.30 0.70932401 12 19.997 1 1.949 0.026 0.1858 0.0023 0.46608 0.0761 0.0013 1103 1103 100 10957 11 10957 11 10957 11 10957 11 10957 11 10013 11 10013 101 10957 11 10013 10113 10113 10113 101111 10111 10111 <t< td=""><td>FC-1 - 2</td><td>160.91</td><td>70.63</td><td>0.43894102</td><td>15.9</td><td>9.6</td><td>99.954</td><td>-</td><td>1.966</td><td>0.0330</td><td>0.18730</td><td>0.0023</td><td>0.19319</td><td>0.07620</td><td>0.0015</td><td>1100.3</td><td>39.4</td><td>1103.9</td><td>11.0</td><td>1106.9</td><td>13</td><td>100.3</td></t<> | FC-1 - 2 | 160.91 | 70.63 | 0.43894102 | 15.9 | 9.6 | 99.954 | - | 1.966 | 0.0330 | 0.18730 | 0.0023 | 0.19319 | 0.07620 | 0.0015 | 1100.3 | 39.4 | 1103.9 | 11.0 | 1106.9 | 13 | 100.3 |
| 355 17780 0.62276708 168 9 99933 1 1956 0.0031 0.1031 1103.2 34.1 1100.4 100 1095.3 12 1 3558 194.10 0.57802263 10 11 99944 1 1956 0.0310 0.18524 0.022 0.38211 0.07543 3.16 1096.3 3.1100.9 13.0 1001 14 1093 3.10 1100.3 3.10 1100.3 3.1100.9 13.10 3.5 1100.9 14 1095.3 3.1100.9 14 1095.3 3.1100.9 110 1095.1 13 1100.3 13.1100.9 3.10 1100.3 3.1100.9 13 1103.3 13 1100.3 3.1100.9 13 | FC-1 - 3 | 429 | 304.30 | 0.70932401 | 12 | 12 | 99.972 | 1 | 1.949 | 0.0260 | 0.18586 | 0.0023 | 0.46608 | 0.07614 | 0.0012 | 1098.8 | 31.5 | 1097.7 | 9.1 | 1098.9 | 12 | 100.1 |
| 335.8 194.10 0.57802263 10 11 99.944 1 194.5 0.0075 0.0012 1099.8 35.8 1090.7 11.0 1095.3 13.1 105.3 331.3 0.217.6 0.13570 0.18570 0.0024 0.41111 0.0078 36.8 1909.7 11.0 1099.8 31.1 1000.0 140 1095.4 13 289.6 143.12 0.495341 6 1 99.91 1 1.955 0.020 0.18470 0.0023 0.1975 1093.8 34.3 1100.03 140 1095.5 13 2752 166.60 0.65641341 48 9.997 1 1.956 0.020 0.18470 0.0023 0.1975 1091.4 1095.5 13 1 2751 121.42 0.55641341 48 9.9997 1 1.956 0.020 0.18541 0.0023 0.4213 0.011 1091.5 13 11 1095 13 11 1.956 0.020 | FC-1 - 5 | 285.5 | 177.80 | 0.62276708 | 16.8 | 6 | 99.933 | 1 | 1.956 | 0.0300 | 0.18518 | 0.0022 | 0.38846 | 0.07631 | 0.0013 | 1103.2 | 34.1 | 1100.4 | 10.0 | 1095.1 | 12 | 99.5 |
| $ \begin{array}{cccccccccccccccccccccccccccccccccccc$ | FC-1 - 6 | 335.8 | 194.10 | 0.57802263 | 10 | 11 | 99.944 | 1 | 1.945 | 0.0270 | 0.18624 | 0.0022 | 0.38211 | 0.07599 | 0.0012 | 1094.8 | 31.6 | 1096.3 | 9.3 | 1100.9 | 12 | 100.4 |
| 105.3 33.13 0.31462488 -3.3 87 99.875 1 1.955 0.0400 0.18520 0.0024 0.19263 0.018 46.9 1100.0 14.0 149.1 1095.4 13 289.6 143.42 0.49523481 6 11 99.914 1 1.957 0.023 0.1877 0.07595 0.0193 10.93 34.3 110.03 96 1105.3 13 1 275.2 166.60 0.665346074 96 91 1 1.955 0.18670 0.022 0.29226 0.07610 10.01 1009.1 90 110.3 95 110 1095.5 13 12 13 2051 121.42 0.55641341 48 9 10 1056.1 90.995 10 110.20 12 12 13 110 1095.5 13 11 110.8 46.9 110.01 100 102 10 100 110 1095.4 13 12 12 12 | FC-1 - 7 | 217.8 | 102.72 | 0.47162534 | 9 | 11 | 99.969 | 1 | 1.956 | 0.0310 | 0.18580 | 0.0024 | 0.42121 | 0.07618 | 0.0014 | 1099.8 | 36.8 | 1099.7 | 11.0 | 1098.3 | 13 | 9.96 |
| 2896 143.42 0.49523481 6 11 99.91 1 1.957 0.0280 0.18770 0.0073 0.107595 0.0013 1100.3 34.3 1100.3 96 1105.3 13 2752 166.60 0.60337791 14 12 99.91 1 1.956 0.0260 0.18471 0.0022 0.22026 0.07641 0.0015 110.6 39.2 1092.6 110 99.5 13 2051 121.42 0.5520039 14 96 9.9347 1 1.956 0.0320 0.1857 0.0024 0.5181 0.1953 110.0 90 110.0 90 110.0 109 11 10957 13 110.2 10956 11.0 10955 13 1102 1095 110.2 10956 11.0 10957 13 1102 10957 13 1102 10957 13 1102 10957 13 1102 1095 110 109 1102 1010 1010 | FC-1 - 8 | 105.3 | 33.13 | 0.31462488 | -3.3 | 8.7 | 99.875 | 1 | 1.955 | 0.0400 | 0.18520 | 0.0024 | 0.19263 | 0.07660 | 0.0018 | 1110.8 | 46.9 | 1100.0 | 14.0 | 1095.4 | 13 | 9.66 |
| $ \begin{array}{cccccccccccccccccccccccccccccccccccc$ | FC-1 - 9 | 289.6 | | 0.49523481 | 9 | 11 | 99.914 | 1 | 1.957 | 0.0280 | 0.18700 | 0.0023 | 0.19674 | 0.07595 | 0.0013 | 1093.8 | 34.3 | 1100.3 | 9.6 | 1105.3 | 13 | 100.5 |
| 4699 312.70 0.66546074 9.6 9.4 9.9568 1 1.956 0.0126 0.16511 0.0012 1098.0 31.6 1100.1 90< 110 1095.5 12 2051 121.42 0.5920039 14 9.6 9.9344 1 1.953 0.0330 0.18570 0.0024 0.26785 0.07664 0.0014 1104.8 36.6 1090.1 100 110 100 <td< td=""><td>FC-1 - 10</td><td>275.2</td><td>166.60</td><td>0.60537791</td><td>14</td><td>12</td><td>16.66</td><td>1</td><td>1.935</td><td>0.0320</td><td>0.18410</td><td>0.0023</td><td>0.02775</td><td>0.07640</td><td>0.0015</td><td>1105.6</td><td>39.2</td><td>1092.6</td><td>11.0</td><td>1089.5</td><td></td><td>99.7</td></td<> | FC-1 - 10 | 275.2 | 166.60 | 0.60537791 | 14 | 12 | 16.66 | 1 | 1.935 | 0.0320 | 0.18410 | 0.0023 | 0.02775 | 0.07640 | 0.0015 | 1105.6 | 39.2 | 1092.6 | 11.0 | 1089.5 | | 99.7 |
| $ \begin{array}{cccccccccccccccccccccccccccccccccccc$ | FC-1 - 11 | 469.9 | 312.70 | 0.66546074 | 9.6 | 9.4 | 99.968 | - | 1.956 | 0.0260 | 0.18677 | 0.0022 | 0.29226 | 0.07611 | 0.0012 | 1098.0 | 31.6 | 1100.1 | 9.0 | 1103.8 | | 100.3 |
| 325.1 213.40 0.65641341 4.8 9.9 9.975 1 1.956 0.0200 0.18644 0.0023 0.42048 0.07614 0.0015 1996.1 3.42 1099.7 100 1102.0 12.7 189.93 8.055 0.424630 24 11 9.927 1 1.940 0.0300 0.18550 0.0023 0.21203 0.07610 0.0015 1995.1 3.65 1101.8 110 1096.2 13 181.4 81.80 0.45093716 4.8 8.2 9.947 1 1.952 0.0340 0.18540 0.0023 0.21203 0.07640 0.0014 1105.6 3.66 1101.8 110 1096.2 13 168.3 71.70 0.42055692 -3 11 1.9947 1 1.952 0.0330 0.18540 0.0023 0.11335 0.07640 0.0014 1097.7 3.68 1098.6 120 1094.2 13 2284 112.50 0.42055692 -3 11 1.9947 1 1.952 0.0290 0.18540 0.0023 0.11355 0.07640 0.0014 1097.7 368 1098.6 98 1033.6 259.3 47.21 0.07877524 6 11 19 99948 1 1.95300 0.0072 0.05350 0.0073 0.5550 0.0072 0.0972 0.0997 0.0012 0.0012 0.05360 0.0012 0.0012 0.05360 0.0012 0.0012 | FC-1 - 12 | 205.1 | 121.42 | 0.5920039 | 1.4 | 9.6 | 99.934 | 1 | 1.953 | 0.0330 | 0.18520 | 0.0024 | 0.26785 | 0.07637 | 0.0014 | 1104.8 | 36.6 | 1099.6 | 11.0 | 1095.5 | | 9.66 |
| | FC-1 - 13 | 325.1 | 213.40 | 0.65641341 | 4.8 | 9.8 | 99.975 | 1 | 1.956 | 0.0290 | 0.18644 | 0.0022 | 0.42048 | 0.07604 | 0.0013 | 1096.1 | 34.2 | 1099.7 | 10.0 | 1102.0 | | 100.2 |
| | FC-1 - 14 | 189.93 | 80.65 | 0.424630 | 24 | 11 | 99.927 | 1 | 1.940 | 0.0300 | 0.18550 | 0.0024 | 0.38374 | 0.07614 | 0.0014 | 1098.8 | 36.8 | 1094.2 | 10.0 | 1097.5 | | 100.3 |
| | FC-1 - 15 | 181.4 | 81.80 | 0.45093716 | 4.8 | 8.2 | 99.904 | - | 1.952 | 0.0340 | 0.18500 | 0.0023 | 0.21203 | 0.07600 | 0.0015 | 1095.1 | 39.5 | 1098.0 | 12.0 | 1094.2 | 13 | 99.7 |
| 228.4 112.50 0.49255692 -3 11 99.947 1 1.950 0.18650 0.0013 0.11335 0.07610 0.0014 1097.7 36.8 1098.6 98 110.32 12.3 599.3 47.21 0.07877524 6 11 99.876 1 0.4026 0.0084 0.05385 0.00073 0.48561 0.05350 0.0012 360.1 50.1 50.7 343.1 6.1 338.5 4.4 664.1 66.00 0.09938262 11 13 99.948 1 0.3890 0.0071 0.55385 0.0075 0.48561 0.05206 0.0010 288.0 43.4 5.3 338.1 4.5 552.8 49.74 0.08997829 2 14 99.86 1 0.3970 0.0073 0.48451 0.05206 0.0012 387.2 5.6 338.4 4.6 552.8 49.74 0.08997829 2 14 99.86 1 0.3970 0.05316 0.0012 | FC-1 - 16 | 168.3 | 71.70 | 0.42602496 | 14.1 | 8.5 | 99.847 | 1 | 1.963 | 0.0330 | 0.18540 | 0.0025 | 0.24315 | 0.07640 | 0.0014 | 1105.6 | 36.6 | 1101.8 | 11.0 | 1096.2 | 13 | 99.5 |
| 59.3 47.21 0.7877524 6 11 99.876 1 0.4026 0.0084 0.05391 0.00073 0.2537 0.05350 0.0012 350.1 50.7 343.1 6.1 338.5 4.4 664.1 66.00 0.09938262 11 13 99.948 1 0.3889 0.0071 0.55356 0.48561 0.05206 0.0010 288.0 43.9 34.1 5.3 33.1 4.5 552.8 49.74 0.8997829 21 15 100.027 1 0.3950 0.0013 0.48561 0.052260 0.0013 337.2 56.4 335.1 4.5 552.8 49.74 0.8997829 2 14 99.86 0.035747 0.0077 0.4842 0.055300 0.0013 337.2 56.4 337.7 57.7 35.3 4.5 647.1 63.40 0.13229009 1 12 99.981 1 0.4018 0.0075 0.66417 0.56413 0.709 37.6 | FC-1 - 17 | 228.4 | 112.50 | 0.49255692 | ς | 11 | 99.947 | Г | 1.950 | 0.0290 | 0.18650 | 0.0023 | 0.11335 | 0.07610 | 0.0014 | 1097.7 | 36.8 | 1098.6 | 9.8 | 1103.2 | 12 | 100.4 |
| 664.1 66.00 0.09938262 11 13 99.948 1 0.3889 0.0071 0.05385 0.48561 0.05206 0.0010 288.0 43.9 34.1 5.3 338.1 4.5 552.8 49.74 0.88997829 21 15 100.027 1 0.3900 0.0088 0.05389 0.00075 0.0362 0.05250 0.0013 307.2 56.4 335.2 6.5 338.4 4.6 647.1 63.40 0.09797558 5 14 99.86 1 0.3950 0.0077 0.05347 0.0072 0.08442 0.05300 0.0012 7.4 377.2 5.7 335.8 4.4 2775 368.80 0.1329009 1 12 99.881 1 0.4018 0.0075 0.05412 0.05412 0.05617 37.6 5.7 337.4 4.5 2775 368.80 0.13229009 1 12 99.981 1 0.40074 0.43045 0.05412 0.0112 | Plesovice-1 | 599.3 | | 0.07877524 | 9 | 11 | 99.876 | - | 0.4026 | 0.0084 | 0.05391 | 0.00073 | 0.25537 | 0.05350 | 0.0012 | 350.1 | 50.7 | 343.1 | 6.1 | 338.5 | 4.4 | 98.7 |
| 552.8 49.74 0.08997829 21 15 100.027 1 0.3900 0.0088 0.05389 0.00075 0.00362 0.05250 0.0013 307.2 56.4 335.2 6.5 338.4 4.6 647.1 63.40 0.09797558 5 14 99.86 1 0.3950 0.0077 0.05347 0.00072 0.08442 0.05300 0.0012 328.8 51.4 337.7 5.7 335.8 4.4 2775 368.80 0.13229009 1 12 99.881 1 0.4018 0.0057 0.05347 0.00074 0.43045 0.05413 0.0009 376.5 33.7 5.7 337.4 4.5 2775 368.80 0.13229009 1 12 99.881 1 0.4018 0.0057 0.05383 0.00074 0.43045 0.05242 0.0011 303.8 47.8 333.7 5.6 338.0 4.5 905.2 94.46 0.10435263 4 10 9.05383 0.00082 0.50617 0.05242 0.0011 303.8 47.8 333.7 | Plesovice-2 | 664.1 | 66.00 | 0.09938262 | 11 | 13 | 99.948 | 1 | 0.3889 | 0.0071 | 0.05385 | 0.00073 | 0.48561 | 0.05206 | 0.0010 | 288.0 | 43.9 | 334.1 | 5.3 | 338.1 | 4.5 | 101.2 |
| 647.1 63.40 0.097797558 5 14 99.86 1 0.3950 0.0077 0.05347 0.00072 0.08442 0.05300 0.0012 328.8 51.4 337.7 5.7 335.8 4.4 2775 368.80 0.1329009 1 12 99.881 1 0.4018 0.05374 0.00074 0.43045 0.05413 0.0009 376.5 35.3 342.9 4.2 357.4 4.5 905.2 94.46 0.10435263 4 10 99.932 1 0.3895 0.0076 0.05383 0.00082 0.56617 0.05242 0.0011 303.8 47.8 333.7 5.6 338.0 5.0 | Plesovice-3 | 552.8 | 49.74 | | 21 | 15 | 100.027 | 1 | 0.3900 | 0.0088 | 0.05389 | 0.00075 | 0.00362 | 0.05250 | 0.0013 | 307.2 | 56.4 | 335.2 | 6.5 | 338.4 | 4.6 | 101.0 |
| 2775 368.80 0.1329009 1 12 99.881 1 0.4018 0.0057 0.05374 0.00074 0.43045 0.05413 0.0009 376.5 35.3 342.9 4.2 337.4 4.5 905.2 94.46 0.10435263 4 10 99.932 1 0.3895 0.0076 0.05383 0.00082 0.50617 0.05242 0.0011 303.8 47.8 333.7 5.6 338.0 5.0 | Plesovice-4 | 647.1 | 63.40 | 0.09797558 | S | 14 | 99.86 | 1 | 0.3950 | 0.0077 | 0.05347 | 0.00072 | 0.08442 | 0.05300 | 0.0012 | 328.8 | 51.4 | 337.7 | 5.7 | 335.8 | 4.4 | 99.4 |
| 905.2 94.46 0.10435263 4 10 99.932 1 0.3895 0.0076 0.05383 0.00082 0.50617 0.05242 0.0011 303.8 47.8 333.7 5.6 338.0 5.0 | Plesovice-5 | 2775 | 368.80 | 0.1329009 | 1 | 12 | 99.881 | 1 | 0.4018 | 0.0057 | 0.05374 | 0.00074 | 0.43045 | 0.05413 | 0.0009 | 376.5 | 35.3 | 342.9 | 4.2 | 337.4 | 4.5 | 98.4 |
| | Plesovice-6 | 905.2 | 94.46 | 0.10435263 | 4 | 10 | 99.932 | 1 | 0.3895 | 0.0076 | 0.05383 | 0.00082 | 0.50617 | 0.05242 | 0.0011 | 303.8 | 47.8 | 333.7 | 5.6 | 338.0 | 5.0 | 101.3 |

408

Copyright © Atlantic Geology, 2018