Petrology, petrogenesis and tectonic setting of plutonic rocks in the North Mountain area, west-central Cape Breton Island, Nova Scotia

Mario F. Justino and Sandra M. Barr

Department of Geology, Acadia University, Wolfville, Nova Scotia B0P 1X0, Canada

Date Received December 21, 1993 Date Accepted April 26, 1994

The Marble Mountain area of west-central Cape Breton Island is underlain mainly by granitoid rocks of the Marble Mountain, Big Brook, and West Bay plutons, migmatitic gneisses of the Lime Hill gneissic complex, and low-grade metasedimentary rocks of the Malagawatch Formation. The Late Precambrian Marble Mountain and Big Brook plutons are composed of hornblende-biotite tonalite to granodiorite. These plutons underwent similar but separate evolutionary histories involving fractionation of plagioclase and hornblende ± biotite. They display petrological similarities to Cordilleran I-type suites, as exemplified by the Peninsular Ranges Batholith, and are interpreted to have formed by partial melting of a mainly basaltic source, and to represent the root zone of a primitive volcanic are at a convergent plate margin. In contrast, the West Bay Pluton consists of megacrystic monzogranite and associated, probably co-genetic, granitic porphyritic dykes. The pluton is a felsic granite with I-type mineralogy but displays evolutionary trends distinct from typical felsic I-, S-, and A-type granites. The tectonic setting is interpreted to be post-orogenic, and the magma may have formed by a high degree of partial melting of a mainly crustal source. The age of the West Bay Pluton is uncertain, but may be Early Ordovician, based on petrological similarity to other granitic plutons in the Bras d'Or terrane which have yielded U-Pb (zircon) ages of ca. 495 Ma.

La région du mont Marble du centre-ouest de l'Île-du-Cap-Breton comprend principalement des roches granitiques des plutons du mont Marble, du ruisseau Big et de la baie Ouest, des gneiss migmatitiques du complexe gneissique de la colline Hill et des roches métasédimentaires de faible grade de la Formation de Mallagawatch. Les plutons du mont Marble et du ruisseau Big, du précambrien tardif sont composés de tonalite à hornblende et biotite et de granodiorite. Ces plutons ont connu des évolutions distinctes mais similaires impliquant la cristallisation fractionnée du plagioclase et de la hornblende ± biotite. Ils montrent des similarités pétrologiques avec les suites de type I de la Cordillière, comme par exemple le batholite de Puninsular Ranges, et sont interprétés comme ayant été formés par la fusion partielle d'une source principalement basaltique, et représentant le soubassement d'un arc volcanique primitif à une bordure de plaques convergentes. En contraste, le pluton de la baie Ouest consiste en monzogranite à mégacristaux et en dykes de granite porphyrique associés et probablement cogénétiques. Le pluton est un granite felsique avec une minéralogie de type I mais qui montre des tendances évolutives distinctes des granites felsiques des types I, S et A. L'environnement tectonique est interprété comme étant post-orogénique, et le magma pourrait s'être formé par un taux élevé de fusion partielle d'une source principalement crustale. L'âge du pluton de la baie Ouest est incertain, mais pourrait être Ordovicien précoce, d'après les similarités pétrologiques avec d'autres plutons granitiques dans le terrain de Bras d'Or, lesquels ont fourni des âges U-Pb (zircons) d'environ 495 Ma.

[Traduit par la rédaction]

INTRODUCTION

The North Mountain area in west-central Cape Breton Island (Fig. 1) is underlain by varied granitoid and metamorphic rocks (Fletcher, 1881; Guernsey, 1928; Kelley, 1967; Milligan, 1970). The area is part of the Bras d'Or terrane (Barr and Raeside, 1989; Raeside and Barr, 1990), and hosts significant mineral deposits (Milligan, 1970; Sangster *et al.*, 1990a). This paper is based on a M.Sc. thesis project (Justino, 1991) which focused on the geology of the granitoid rocks of North Mountain. It describes the field relations, petrography, and geochemistry of the granitoid rocks, and interprets their petrogenesis and tectonic setting.

GEOLOGICAL SETTING

The Bras d'Or terrane is characterized by low-pressure cordierite-andalusite gneiss, low- to high-grade metasedimentary and minor metavolcanic rocks, and abundant plutonic rocks

Atlantic Geology 30, 47-64 (1994) (Raeside and Barr, 1990). Many of the plutonic units have U-Pb (zircon) ages of 565 to 555 Ma, but locally granitic plutons yielded ages of ca. 495 Ma (Dunning *et al.*, 1990; Barr *et al.*, 1990). The Bras d'Or terrane has been correlated with areas in both southern Newfoundland and New Brunswick (Barr and Raeside, 1989; Barr *et al.*, 1990; Raeside and Barr, 1990), but its regional significance and relationship to the adjacent Mira terrane are controversial (e.g., Keppie *et al.*, 1990, 1991).

In the North Mountain area, the characteristic metamorphic units of the Bras d'Or terrane are represented by the Lime Hill gneissic complex and Malagawatch Formation (Fig. 1), both of which were included in the George River Group prior to the present study (Chatterjee, 1980; Kelley, 1967; Milligan, 1970). The Lime Hill gneissic complex consists of polydeformed migmatitic paragneiss and less abundant orthogneiss, amphibolite, marble, and calc-silicate rocks, intruded by granitoid sheets of varied composition. Marble units in the complex host the Lime Hill zinc occurrence (Sangster *et al.*, 1990a). The age of the complex is uncertain, but Late Precambrian to Early Cam-

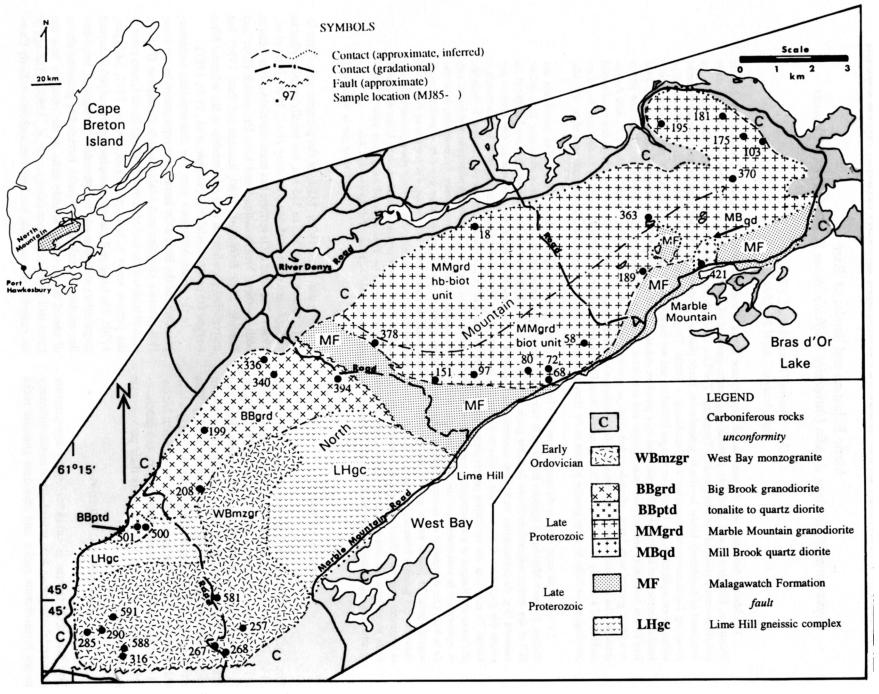


Fig. 1. Geology of the North Mountain area in west-central Cape Breton Island (after Justino, 1991).

brian dates from granitic sheets in the complex (Sangster *et al.*, 1990b) provide a minimum age. The Malagawatch Formation is composed mainly of low-grade metapelite, calcitic and dolomitic carbonate-bearing rocks, quartzite, and minor mafic metavolcanic rocks. The age of the formation and its relationship to the Lime Hill gneissic complex are uncertain (Raeside and Barr, 1990; Sangster *et al.*, 1990a, b).

Based on field studies and petrography (Justino, 1991), the granitoid rocks of the North Mountain area are divided into the Marble Mountain, Big Brook, and West Bay plutons. In addition to these large bodies, a small pluton (Mill Brook quartz diorite) occurs southeast of the Marble Mountain Pluton and an unnamed tonalite-diorite body occurs southwest of the Big Brook Pluton (Fig. 1).

Keppie *et al.* (1990) reported 40 Ar/ 39 Ar dates of 555 ± 5 Ma and 545 ± 6 Ma for hornblende in plutonic units of the North Mountain area; on the basis of locations indicated by Keppie *et al.* (1990), the former date appears to be from the eastern part of the Marble Mountain Pluton, and the latter from the Mill Brook quartz diorite. These cooling ages are consistent with U-Pb ages of ca. 565 to 555 Ma reported from other dioritic, tonalitic, and granodioritic plutons in the Bras d'Or terrane (Dunning *et al.*, 1990; Barr *et al.*, 1990).

Carboniferous sedimentary rocks unconformably overlie the metamorphic and plutonic rocks around the periphery of North Mountain (Fig. 1).

FIELD RELATIONS AND PETROGRAPHY

Marble Mountain Pluton

The Marble Mountain Pluton consists of grey, medium- to coarse-grained, locally K-feldspar megacrystic granodiorite gradational to tonalite (Fig. 2); for simplicity, it is termed granodiorite. It is subdivided into hornblende-biotite granodiorite and biotite granodiorite units which are inferred to be gradational. The pluton intruded rocks of the Malagawatch Formation which outcrop along its southwestern and southeastern margins. Observed contacts between the pluton and host rocks are steep to vertical. Xenoliths of the Malagawatch Formation occur mostly in the biotite granodiorite, whereas sparse, small, hornblenderich enclaves are abundant in the hornblende-biotite granodiorite. Rare aphanitic to medium-grained granitic dykes and more numerous andesitic and basaltic dykes have intruded the pluton.

Texture in the Marble Mountain Pluton is allotriomorphic to hypidiomorphic granular. Plagioclase occurs as clusters of anhedral to subhedral crystals; grains analyzed by electron microprobe range in composition from An_{42} to An_{25} (Justino, 1991). Quartz forms interstitial, fine- to coarse-grained aggregates of anhedral grains with intergrown, irregular boundaries. Potassium feldspar (microcline), in amounts of 1% to 12%, is also mainly anhedral and interstitial, but locally forms megacrysts in the hornblende-biotite granodiorite. Biotite and hornblende (where present) are generally separate subhcdral grains. The amphibole is magnesio-hornblende with average Fe/Fe+Mg ratio of 0.44 (Justino, 1991). The biotite has an av-

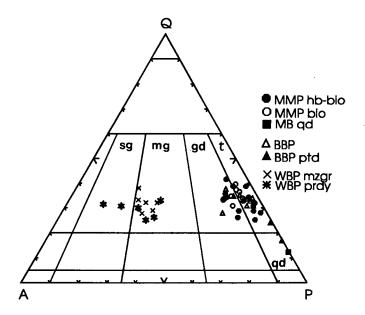


Fig. 2. Plot of modal compositions of samples from the Marble Mountain hornblende-biotite (MMP hb-bio) and biotite (MMP bio) granodiorite units, Mill Brook quartz diorite (MB qd), Big Brook Pluton (BBP) and peripheral tonalite-diorite (BBP ptd), and West Bay monzogranite (WBP mzgr) and porphyry dykes (WBP prdy). Fields on QAP (Quartz-Alkali Feldspar-Plagioclase) diagram are after Streckeisen (1976): qd = quartz diorite; t = tonalite; gd = granodiorite; mg = monzogranite; sg = syenogranite.

erage Fe/Fe+Mg ratio of 0.51, and shows only slight variation in composition between the biotite granodiorite and hornblendebiotite granodiorite (Justino, 1991). Accessory minerals include apatite, zircon, titanite, allanite, and opaque minerals; the latter are mainly magnetite, but ilmenite and pyrite are also present. Alteration is generally slight to moderate, and secondary minerals include sericite, saussurite, chlorite, epidote, titanite, muscovite, calcite, and opaque minerals.

Big Brook Pluton

The Big Brook Pluton consists of relatively homogeneous, white to pale pink, medium-grained hornblende-biotite granodiorite to tonalite (Fig. 2). It is well exposed along major streams, but contacts with surrounding host rocks were not observed and hence its borders are not well defined. The contact with the Lime Hill gneissic complex is inferred to be intrusive, but the pluton is in faulted contact with the Malagawatch Formation. The few enclaves observed in the Big Brook Pluton are typically rounded, small, hornblende-rich, and of dioritic composition. The pluton is cut by rare mafic and granitic dykes, similar to those that cut the Marble Mountain Pluton.

Plagioclase is mostly subhedral with irregular edges; compositions obtained by electron microprobe range from An_{52} to An_{33} (Justino, 1991). Quartz forms aggregates of anhedral grains with undulose extinction. Microcline is interstitial, anhedral, and typically poikilitic, enclosing mostly plagioclase grains. Biotite grains are anhedral to subhedral; average Fe/ Fe+Mg ratio (0.36; Justino, 1991) is lower than in the Marble Mountain Pluton. Amphibole is commonly less abundant than biotite, and varies from irregular anhedral to nearly euhedral grains up to 1 cm in length. As in the Marble Mountain Pluton, the amphibole is magnesio-hornblende, but average Fe/Fe+Mg ratio (0.36) is lower than in the Marble Mountain Pluton (Justino, 1991). Apatite and opaque minerals are the most common accessory phases; zircon, allanite, and titanite are less common. The dominant opaque mineral is magnetite with minor ilmenite and pyrite. Secondary minerals include sericite, saussurite, chlorite, epidote, titanite, muscovite, calcite, and opaque minerals. All samples display evidence of postintrusional deformation such as undulose extinction in quartz, kinked biotite, and microfractures.

West Bay Pluton

The West Bay Pluton consists of pink to red, coarse-grained granite, with potassium feldspar megacrysts up to 5 cm in size. Similar rocks have been exposed by quarrying in the Sugar Camp gypsum quarry 10 km west of the area shown on Figure 1, and hence the pluton may be much more extensive than shown on Figure 1. The granite is highly fractured and typically disintegrates to gravel-sized, angular fragments. Scattered porphyritic, aplitic, and mafic dykes cut the pluton. Modal compositions of samples from the West Bay Pluton plot in the monzogranite field (Fig. 2). Following Streckeisen (1976), albitized plagioclase was plotted as plagioclase on this diagram, rather than as alkali feldspar.

Both plagioclase and potassium feldspar in the West Bay Pluton are pink due to hematitic staining. Potassium feldspar occurs both as anhedral groundmass grains and as euhedral to subhedral megacrystic grains. Plagioclase is albitized, and analyzed grains give compositions of Ab₉₉ to Ab₉₂ (Justino, 1991). Some grains contain orthogonal inclusions of quartz and exhibit chessboard texture (patchwork albite-twinned grains). Carten (1986) reported similar features where plagioclase had replaced original K-feldspar during hydrothermal alteration.

Quartz forms coarse-grained, irregular masses of interlocking, anhedral phenocrysts with highly sutured grain boundaries. Mafic minerals form between 3% and 10% of the rock and have mainly been altered to chlorite. Rare mafic mineral-rich patches about 2 mm to 10 mm in diameter may represent relict enclaves. Apatite and zircon are common accessory phases, whereas titanite and allanite are less common. Ilmenite and magnetite are present in a ratio of about 2:1; the ilmenite has been completely replaced by secondary phases, but magnetite is mainly unaltered, anhedral, and smaller in size than ilmenite. Pyrite grains are scarce. Alteration is intense throughout the pluton, and all samples show features of post-intrusion deformation such as fractures and undulose extinction in quartz.

Porphyritic dykes in the West Bay Pluton are mineralogically similar to their host rocks, but have hiatal porphyritic textures and are less fractured and altered. K-feldspar is the dominant phenocryst phase. Interstitial granophyre is present in some dykes. Plagioclase grains yield compositions ranging from An_{42} to An_{32} , and relict amphibole is ferroedenitic hornblende, with a high Fe/Fe+Mg ratio of 0.77. This ratio is similar to that in biotite in the same sample (Justino, 1991).

Minor plutons

A small body of medium- to coarse-grained tonalite to quartz diorite outcrops at the southwestern end of the Big Brook Pluton. Because of limited outcrop, its boundaries are not well defined; it is assumed to be a peripheral unit possibly related to the Big Brook Pluton. Although similar in appearance to the Big Brook granodiorite/tonalite, it differs in containing less quartz and alkali feldspar, and a higher proportion of mafic minerals (hornblende and biotite).

The Mill Brook quartz diorite intruded rocks of the Malagawatch Formation near the mouth of Mill Brook. It is medium- to coarse-grained and locally porphyritic, with plagioclase phenocrysts. It consists of about 63% plagioclase, 10% amphibole, 8% biotite, and 9% quartz, with accessory magnetite, apatite, titanite, and allanite.

Whole rock geochemistry

Thirty-two samples from the Marble Mountain, Big Brook, West Bay, and associated minor plutons were analyzed for major and trace elements (Tables 1a, 1b). Two samples from each of the Marble Mountain, Big Brook and West Bay plutons also were analyzed for rare-earth elements. Details of analytical methods and petrographic descriptions of analyzed samples are presented in Justino (1991).

Major element data

The Marble Mountain Pluton shows the largest variation in SiO₂ content (62.6 to 72.0 wt. %); the hornblende-biotite granodiorite unit has lower average SiO₂ (66.3%) than the biotite granodiorite unit (68.4%), but higher average MnO, K₂O, CaO, Fe₂O₃t, and MgO (Table 1a). SiO₂ contents in samples from the Big Brook Pluton have a narrow range from 65.3 to 68.9 wt. %, and the average value (66.2%) is similar to that in the hornblende-biotite granodiorite unit of the Marble Mountain Pluton. Other major element oxide contents are also generally similar in the two plutons; however, the Big Brook Pluton contains less TiO₂ and P₂O₅, at a given SiO₂ content.

The West Bay monzogranite and associated porphyry dykes have similar average SiO₂ contents (71.2 wt. % and 71.0 wt. %, respectively). On average, the monzogranite contains less CaO (0.70 wt. %) than the dykes (1.06 wt. %). This may reflect the albitization of plagioclase in the monzogranite. However, the average Na₂O contents are nearly the same (3.00 wt. %).

In the Marble Mountain Pluton, Al_2O_3 , TiO_2 , Fe_2O_3t , MgO, and P_2O_5 show good negative correlation with SiO_2 (r = -0.70 to -0.98; e.g., Fig. 3). In the biotite granodiorite unit, K_2O and Na_2O are constant or decrease slightly with increasing SiO₂. In contrast, in the hornblende-biotite unit, K_2O and Na_2O increase with increasing SiO₂. Each unit displays distinct trends (subparallel, with little or no overlap) in MnO and TiO₂, and divergent trends in K_2O , relative to SiO₂ (Fig. 3). Although these units may have been derived from very similar or the same source(s), their major element trends indicate somewhat different evolutionary and/or post-emplacement histories. The Mill Brook quartz diorite sample plots on the extension of most major element trends in the Marble Mountain Pluton, but a large silica gap separates the quartz diorite from the most mafic sample of the Marble Mountain Pluton (Fig. 3). The relationship, if any, between these units is uncertain.

In the Big Brook Pluton, chemical trends are not well defined because they are based on only five samples, four of which have similar SiO₂ contents (Fig. 3). In general, Al₂O₃, Fe₂O₃t, MgO, CaO, and P₂O₅ show strong negative correlation with SiO₂ (r = -0.84 to -0.99); K₂O shows positive correlation (r =0.96), and Na₂O and TiO₂ are poorly correlated with SiO₂. The major element trends for the Big Brook Pluton generally overlap those of the hornblende-biotite granodiorite unit of the Marble Mountain Pluton (e.g., Fig. 3), except for TiO₂ and P₂O₅. The two samples from the peripheral tonalitic to quartz dioritic unit southwest of the Big Brook Pluton have lower SiO₂ contents than the Big Brook samples, but plot along the trends of the Big Brook Pluton and thus may be related to it (Fig. 3).

Major element oxides in the West Bay monzogranite and porphyry dykes generally decrease with increasing SiO_2 , except K₂O shows little correlation with SiO_2 (Fig. 3). Most of the major element trends in the West Bay samples are clearly separate from those of the Marble Mountain and Big Brook plutons, which suggests that the West Bay Pluton is unrelated to the other plutons.

Trace elements

The Marble Mountain Pluton has higher average contents of Zr and Ba compared to the Big Brook Pluton. The Big Brook Pluton displays positive correlation of Nb, Ni, Rb, Y, and Zr with SiO₂ (r = 0.77 to 0.98), whereas for the same elements, the Marble Mountain samples show poor to moderate negative correlation (r = -0.12 to -0.70). The hornblende-biotite granodiorite of the Marble Mountain Pluton contains significantly higher average Cu (31 ppm, or 25 ppm if the sample with 71 ppm is excluded from the average) than the biotite granodiorite (10 ppm).

The West Bay monzogranite and associated porphyry dykes have significantly higher average Rb, Ni, Nb, Y, Th, and U contents, moderately higher Ba, Pb, and Zr, and lower Sr and V compared to the granodioritic Marble Mountain and Big Brook plutons, and generally display trends separate from the other plutons on plots of these elements against silica (Justino, 1991). The nickel content in the West Bay samples (30 ppm) is significantly higher than in average granites, which range from less than 1 ppm to 13 ppm (Whalen *et al.*, 1987); additional analyses are required in order to confirm the accuracy of the Ni analyses.

In all three plutons, Sr shows strong negative correlation with SiO₂ (r = -0.84 to -0.97), suggesting that plagioclase was a major fractionating phase. In the Marble Mountain hornblende-biotite granodiorite unit and in the Big Brook Pluton, Ba and Rb increase with increasing SiO₂, implying that biotite and K-feldspar were not important fractionating phases. In contrast, the Marble Mountain biotite granodiorite unit generally displays a decrease in Ba (Fig. 3) and Rb with increasing SiO₂, which strongly suggests biotite (or less likely K-feldspar) fractionation. In the West Bay monzogranite, Ba shows negative correlation (Fig. 3; r = -0.98) and Rb, positive correlation (r = 0.95), with SiO₂. This may have been caused by combined fractionation of plagioclase and either K-feldspar or biotite, or both. Fractionation models for the evolution of the plutons are discussed in more detail below.

Total REE content is highest in the West Bay Pluton and lowest in the Big Brook Pluton (Table 2, Fig. 4). Samples from all three plutons display light REE enrichment and nearly flat heavy REE. Samples with higher SiO_2 contents show more fractionated patterns and more prominent negative Eu anomalies (Fig. 4).

GEOCHEMICAL MODELLING

Granitic rocks have been described as 'mushes' comprised of variable mixtures of cumulate crystals and trapped interstitial melt (McCarthy and Groves, 1979; Tindle and Pearce, 1981). We attempted to model the chemical variations shown by the plutons in the study area by qualitatively determining which mineral phases, if removed from the melt or separated from the crystal mush, would produce the observed chemical trends. Major and large-ion-lithophile (LIL) element trends are compared to calculated fractionation trends, or vectors, for appropriate mineral phases. Calculated major element fractionation trends (and mass balance estimates) were derived by subtracting representative mineral compositions, based on available microprobe data (Justino, 1991) or published data, from an appropriate rock composition. Fractionation vectors for LIL elements were calculated using the equation for Rayleigh fractionation and using appropriate partition coefficients compiled from published data.

Major element modelling

The possible role of the major mineral phases, plagioclase, hornblende, biotite, and K-feldspar (the latter is a euhedral phase only in the West Bay Pluton), is interpreted graphically using major element oxide plots (Fig. 5a-f), in which general trends in the various units are compared to calculated mineral fractionation trends. Chemical trends are defined by the following sample pairs, which exemplify, in general, the chemical trend in each unit with decreasing SiO₂: Marble Mountain hornblende-biotite granodiorite unit, samples 363 and 195 (trend 1); Marble Mountain biotite granodiorite unit, samples 72 and 378 (trend 2); Big Brook Pluton, samples 394 and 208 (trend 3); West Bay Pluton, samples 257 and 267 (trend 4).

Visual comparison of the chemical trends defined by these samples to the calculated mineral trends (Fig. 5a-f) suggests that in the Marble Mountain hornblende-biotite granodiorite unit and the Big Brook Pluton, plagioclase and hornblende were the dominant fractionating phases; in the Marble Mountain biotite granodiorite unit, biotite was an important fractionating phase; in the West Bay Pluton, plagioclase and biotite are most likely to have been the dominant fractionating phases, whereas K-feldspar does not appear to have been a major fractionating phase.

Mass balance estimates of mineral proportions required to approximate major element trends 1 to 4 of selected sample

Unit: hor	nblende-b	iotite gra	anodiorit	e						Unit: b	piotite gr	anodiorit	é					Mill Brook quartz diorite
Sample	18	103	175	181	189	195	363	370	average n = 8	58	68	72	80	97	151	378	average n = 7	421
Major El	ements (w	vt. %)									-							
SiO ₂	66.24	62.59	64.33	67.92	65.60	70.81	64.28	68.23	66.25	68.34	65.85	65.18	72.02	67.66	68.77	70.96	68.40	53.53
TiO ₂	0.51	0.58	0.49	0.40	0.57	0.27	0.66	0.40	0.49	0.56	0.70	0.54	0.41	0.46	0.47	0.35	0.50	0.73
Al ₂ Õ ₃	15.70	16.99	16.72	15.65	16.02	15.13	16.30	15.49	16.00	15.37	15.72	16.20	13.85	16.19	15.69	14.71	15.39	18.3
$Fe_2O_3^{t}$	4.68	5.39	4.44	3.58	4.27	2.16	4.94	3.45	4.11	3.45	4.69	4.13	2.43	3.35	3.26	2.80	3.44	8.12
MnO	0.11	0.12	0.12	0.11	0.08	0.08	0.12	0.10	0.11	0.08	0.07	0.09	0.06	0.09	0.05	0.06	0.07	0.13
MgO	1.97	2.55	2.12	1.67	2.11	1.28	2.09	1.62	1.93	1.41	2.19	1.82	1.49	1.48	1.78	1.27	1.63	4.18
CaO	3.43	4.17	3.67	3.03	2.91	2.17	3.72	2.78	3.24	2.93	2.33	3.18	1.52	3.05	2.82	2.78		7.47
Na ₂ O	3.82	3.84	3.97	4.03	4.74	4.14	4.01	4.16	4.09	4.23	4.55	4.27	4.27	4.48	4.26	4.21	4.32	3.45
к ₂ õ	2.07	1.75	2.00	2.07	1.85	2.51	1.76	1.56	1.95	1.69	1.28	1.79	1.46	1.44	1.25	1.50		0.52
$P_{2}O_{5}$	0.15	0.15	0.15	0.12	0.17	0.08	0.18	0.12	0.14	0.14	0.17	0.17	0.08	0.18	0.11	0.09		0.18
LÕI	0.90	1.60	1.70	1.10	1.30	1.00	1.70	1.10	1.30	1.10	3.30	1.70	1.50	1.10	1.40	0.08		3.1
Total	99.58	99.73	99.71	99.6 8	99.62	99.63	99.76	99.01	99.59	99.30	100.85	99.07	99.09	99.48	99.86	98.81	99.49	99.71
Normativ	ve Mineral	logy (wt.	%)															
Q	25.11	19.92	22.02	27.18	21.16	30.55	22.62	29.59	24.77	28.88	26.07	23.86	36.60	27.32	30.40	32.73	29.41	7.87
è	1.32	1.59	1.75	1.59	1.36	1.88	1.50	2.24	1.65	1.62	3.11	1.92	2.74	2.19	2.51	1.34		
Or	12.43	10.58	12.09	12.44	11.15	15.06	10.64	9.44	11.73	10.19	7.78	10.89	8.86	8.67	7.52	8.99		3.20
Ab	32.86	33.23	34.38	34.67	40.91	35.57	34.72	36.03	35.30	36.53	39.59	37.21	37.08	38.62	36.69	36.15	37.41	30.39
An	16.30	20.16	17.63	14.49	13.59	10.40	17.68	13.32	15.45	13.90	10.75	15.10	7.20	14.22	13.51	13.40	12.58	34.26
Di																		2.52
Hy	8.43	10.48	8.71	6.89	8.30	4.82	8.78	6.68	7.89	5.82	8.70	7.58	5.37	6.08	6.67	5.18	6.49	16.08
Mt	2.21	2.56	2.11	1.69	2.02	1.02	2.35	1.64	1.95	1.63	2.24	1.97	1.16	1.58	1.54	1.32	1.63	3.80
11	0.99	1.13	0.95	0.77	1.10	0.52	1.28	0. 78	0.94	1.09	1.37	1.06	0.80	0.89	0.91	0.68	0.97	1.44
Ар	0.35	0.36	0.36	0.28	0.40	0.19	0.43	0.29	0.33	0.33	0.41	0.41	0.19	0.43	0.26	0.21	0.32	0.43
D.I.	70.40	63.73	68.49	74.29	73.22	81.18	67.98	75.06	71.79	75.60	73.44	71.96	82.54	74.61	74.61	77.87	75.80	41.46
Trace Ele	ements (pj	om)																
В	50	24	32	18	145	35	32	18	44	31	33	18	30	32	31	13	27	19
Ba	350	375	387	553	505	639	550	424	473	631	109	566	321	526	366	408	418	68
Cu	29	37	71	22	24	13	21	28	31	18	5	18	6	8	11	3	10	36
Cr	19	26	23	24	25	26	25	34	25	25	20	20	26	27	28	41	27	32
Ga	16	17	18	18	18	16	16	17	17	17	19	19	14	18	15	15	17	21
Mo	3	2	2	3	7	3	3	3	3	5	4	4	3	4	3	4	4	3

Table 1a. Major elements, trace elements, and normative mineralogy for the Marble Mountain granodiorite and peripheral Mill Brook quartz diorite

ЧN	7	11	11	6	6	6	12	6	10	13	[]	11	6	12	6	×	10	9
ïZ	4	10	7	٢	11	4	10		8	18	11	11	1	4	1	I	7	12
Pb	11	11	Ś	7	13	16	7	6	10	7	m	ę	Ś	14	6	11	7	<u></u>
Rb	73	56	72	45	42	60	45	41	54	40	42	42	43	32	25	28	36	13
Sn	5.3	2.7	1.4	2.1	1.5	1.3	2.5	1.7	2.3	2.9	1.8	1.7	0.9	2.7	2.7	2.3	2.1	2.3
Sr	273	341	332	263	357	254	337	260	302	282	302	331	245	280	251	231	275	370
ЧĽ	4	2	7	ý	10	6	7	9	S	œ	9	9		7	7	Ś	\$	
N	1.1	1.7	1.5	1	1.5	2.5	1.1	1	1.4	1.7	1.4	0.8	0.5	0.9	0.6	1.5	1.1	0.9
>	80	116	94	63	73	31	81	60	75	43	63	59	44	46	45	34	48	208
Υ	15	22	20	16	24	14	31	13	19	51	33	21	12	19	13	15	23	17
Zn	64	69	70	55	65	38	75	50	61	52	55	58	44	70	47	43	53	75
Zr	155	124	131	120	245	96	222	116	151	213	389	226	150	177	210	147	216	68
LOI = 1	oss on ign.	ition																

Fe₂O₃^t = Fe total as Fe₂O₃ Norm FeO/(FeO+(.9)Fe₂O₃) ratios from Le Maitre, 1976: 0.60 for granite; 0.68 for granodiorite; 0.69 for diorite

pairs (parent-daughter compositions) in the various units are listed in Table 3. These estimates were derived by adjusting least-square mixing estimates to the observed trends by using spreadsheet programs with graphic capabilities. Results indicate that removal of primarily plagioclase and hornblende at 2:1 ratio, and minor biotite, approximates the major element variation exhibited by the Marble Mountain hornblende-biotite granodiorite (trend 1). In contrast, major element variation in the Marble Mountain biotite granodiorite (trend 2) can be attributed to fractionation dominated by plagioclase and biotite at 2:1 ratio. Estimates for the Big Brook Pluton indicate possible fractionation dominated by plagioclase and hornblende at 1.8:1 ratio and little or no biotite removal; the results are similar to those for the hornblende-biotite granodiorite unit of the Marble Mountain Pluton. Mass balance estimates of the major element variation in the West Bay Pluton (trend 4) can be attributed to fractionation dominated by plagioclase and biotite at 2.8:1 ratio and minor hornblende. Using K-feldspar as a fractionating phase in mass balance calculations for the West Bay Pluton did not produce reasonable results, and hence it was not used in the calculations.

Large-ion-lithophile (LIL) element modelling

Because LIL elements occur mainly in major minerals, they can be used to model the major fractionating phases (Tindle and Pearce, 1981). In plots involving Sr, Rb, and Ba (Fig. 6ad), we compare the observed LIL variations in the various units with calculated mineral fractionation vectors and with mass balance trends: the latter were constructed with major mineral ratios and degree of fractionation derived from the mass balance calculations.

Compared to calculated mineral vectors, the LIL variations in the Marble Mountain hornblende-biotite granodiorite and in the Big Brook Pluton, which are nearly parallel, agree with fractionation dominated by plagioclase and hornblende. In the Marble Mountain biotite granodiorite, LIL variations indicate primarily plagioclase and biotite fractionation (Fig. 6a, b). The LIL trends in the Marble Mountain units and the Big Brook Pluton show good agreement with mass balance vectors (trends 1 to 3), except in magnitude.

LIL variations in the West Bay monzogranite and porphyry dykes are compared to calculated mineral fractionation vectors and the mass balance vector (trend 4) (Fig. 6c, d). Because of large variations in partition coefficient values in evolved magmas, the mineral fractionation vectors were constructed using both low and high partition coefficients from silicic magmas (Nash and Crecraft, 1985); mass balance vector 4 was constructed with low partition coefficients only. Compared to mineral vectors, observed LIL variations in the West Bay monzogranite appear to have been dominated by plagioclase \pm biotite \pm K-feldspar fractionation, whereas mass balance calculations suggest plagioclase, biotite, and possibly minor hornblende as fractionating phases. Considering uncertainties in partition coefficients, the mass balance vector (trend 4) generally agrees with observed LIL variations, except in magnitude.

Pluton: B	ig Brook								Pluton	: West B	ay								
Unit: hor	nblende-b	oiotite gra	nodiorit	e			tonalite pe	tz diorite to eripheral to rook pluton	Unit: r	nonzogra	nite				Unit:	porphyr	y and gra	nophyric	dykes
Sample	199	208	336	340	394	average n = 5	500	501	257	267	285	581	588	average n = 5	268	290	316	591	average n = 4
Major Ele	ements (w	rt. %)									<u>*-</u>								
SiO ₂	65.27	68.86	65.80	65.33	65.64	66.18	60.83	56.33	69.52	72.13	71.70	69. 3 0	73.41	71.21	69.66	69.05	70.71	74.50	70.98
TiO ₂	0.34	0.32	0.29	0.33	0.31	0.32	0.53	0.77	0.55	0.30	0.40	0.53	0.31	0.42	0.53	0.60	0.42	0.24	0.45
Al ₂ Ō ₃	16.01	14.89	16.18	16.56	15.90	15.91	16.59	17.38	14.07	12.98	13.96	14.17	13.19	13.67	13.80	13.93	14.12	13.02	13.72
Fe ₂ O ₃ ^L	4.40	3.48	3.86	4.11	4.32	4.03	6.40	8.23	4.12	2.37	3.14	3.77	2.88	3.26	3.58	4.22	3.16	1.93	3.22
MnÕ	0.11	0.10	0.11	0.11	0.14	0.11	0.15	0.20	0.06	0.04	0:06	0.05	0.05	0.05	0.07	0.06	0.06	0.04	0.06
MgO	2.32	1.66	2.06	2.24	2.40	2.14	3.21	3.53	1.09	0.82	0.85	1.00	0.94	0.94	0.88	0.97	0.82	0.65	0.83
CaO	3.37	2.54	3.70	4.32	4.12	3.61	5.03	5.72	0.99	0.40	0.69	1.11	0.33	0.70	1.63	1.52	0.85	0.25	1.06
Na ₂ O	3.88	3.78	3.53	3.76	3.49	3.69	3.23	3.75	3.22	2.90	2.94	3.14	2.82	3.00	3.01	2.97	3.09	2.81	2.97
к ₂ о	1.93	2.86	1.95	1.87	1.69	2.06	1.60	1.27	4.82	5.28	5.02	4.85	4.74	4.94	5.22	4.69	5.46	5.30	5.17
P ₂ O ₅	0.11	0.09	0.11	0.11	0.11	0.11	0.12	0.23	0.14	0.07	0.10	0.14	0.07	0.10	0.12	0.15	0.09	0.05	0.10
LOI	2.20	1.40	1.70	0.90	1.40	1.52	1.60	1.80	1.20	1.10	0.09	1.90	1.00	1.06	0.06	1.70	0.90	0.90	0.89
Total	99.24	99.98	99.29	99.64	99.52	99.67	99.29	99.21	99.78	98.39	98.95	99.96	99.74	99.36	98.56	99.86	99.68	99.69	99.45
Normativ	e Mineral	logy (wt.	%)																
Q	24.01	27.52	26.44	22.92	25.76	25.33	18.99	10.31	28.60	33.61	32.67	28.85	36.81	32.11	27.45	29.29	28.77	36.56	30.52
è	1.72	1.19	1.85	0.77	1.13	1.33	0.71		2.13	1.99	2.71	2.12	3.03	2.40	0.53	1.60	1.82	2.36	1.58
Or	11.70	17.18	11.84	11.22	10.21	12.43	9.72	7.75	28.96	32.11	30.06	29.29	28.41	29.77	31.38	28.30	32.72	31.74	31.04
Ab	33.69	32.52	30.69	32.31	30.18	31.88	28.10	32.76	27.71	25.26	25.21	27.16	24.21	25.91	25.91	25.67	26.52	24.09	25.55
An	16.42	12.21	18.12	21.04	20.16	17.59	24.85	27.71	4.06	1.57	2.81	4.69	1.20	2.87	7.43	6.70	3.68	0.93	4.68
Di								0.03											
Hy	9.44	6.90	8.40	8.91	9.65	8.66	13.26	15.44	4.72	3.28	3.69	4.29	3.88	3.97	3.88	4.42	3.60	2.61	3.63
Mt	2.10	1.64	1.84	1.94	2.05	1.91	3.05	3.94	2.43	1.42	1.85	2.24	1.69	1.92	2.11	2.50	1.86	1.13	1.90
n	0.66	0.62	0.57	0.64	0.60	0.62	1.04	1.51	1.06	0.59	0.77	1.03	0.60	0.81	1.02	1.16	0.81	0.46	0.86
Ар	0.26	0.21	0.26	0.26	0.26	0.25	0.29	0.55	0.33	0.17	0.24	0.33	0.17	0.25	0.28	0.36	0.21	0.12	0.24
D.I.	69.40	77.22	68.97	66.45	66.15	69.64	56.81	50.82	85.27	90.98	87.94	85.30	89.43		84.74	83.26	88.01	92.39	
Trace Ele	ements (pr	om)																	
В	32	12	20	29	57	30	20	23	34	8	23			22	23	30	16		23
Ba	281	347	343	372	253	319	317	217	802	563	668	777	529	668	692	606	708	756	691
Cu	11	6	9	10	13	10	30	32	1	10	9	14	2	7	5	14	6	8	8

Table 1b. Major elements, trace elements, and normative mineralogy for the Big Brook granodiorite and peripheral quartz diorite; and West Bay monzogranite and porphry dykes

ATLANTIC GEOLOGY

55

32	17	٠ د		25	21	185	3.6	102	16	3.2	24	44	52	276
28	15		11	17	21	170		86	٢		28	24	34	105
33	18	ŝ	18	27	24	199	3.7	94	26	3.0	18	45	53	324
38	14	15	24	23	20	163	4.0	135	13	3.2	25	48	62	339
27	19	ę	24	31	18	206	3.2	16	17	3.4	24	57	60	335
25	11	ŝ	19	30	18	177	3.3	67	16	2.8	19	50	43	203
	16		22	40	10	187		70	22		11	62	44	214
23	19		20	30	20	155		103	8		28	46	40	22
25	18	e	18	29	23	195	3.8	66	15	3.1	15	46	52	240
28	14	e	16	25	22	189	2.7	78	17	3.0	13	44	32	208
22	18	7	20	27	17	161	3.4	134	20	2.3	30	52	48	332
24	19	7	٢	×	35	37	2.4	322	9	1	183	22	125	140
24	15	7	7	×	20	42	3.2	294	£	1.2	142	20	93	92
30	14	7	×	7	12	61	1.6	277	\$	2.0	99	16	65	92
30	15	7	×	4	10	50	2.4	277	m	1.6	70	16	70	89
35	15	7	7	S	10	53	1.6	315	-	7	76	13	. 19	80
28	12	m	7	6	~	52	1.5	291	4	2.1	53	14	57	61
26	16	7	10	11	23	94	1.4	201	9	2.3	54	23	63	116
29	14	7	8	7	6	56	0.9	301	6	2.2	79	13	02	86
C	Ga	Mo	£	Ņ	Pb	Rb	Sn	Sr	Ę	n	Δ	Y	Zn	Zr

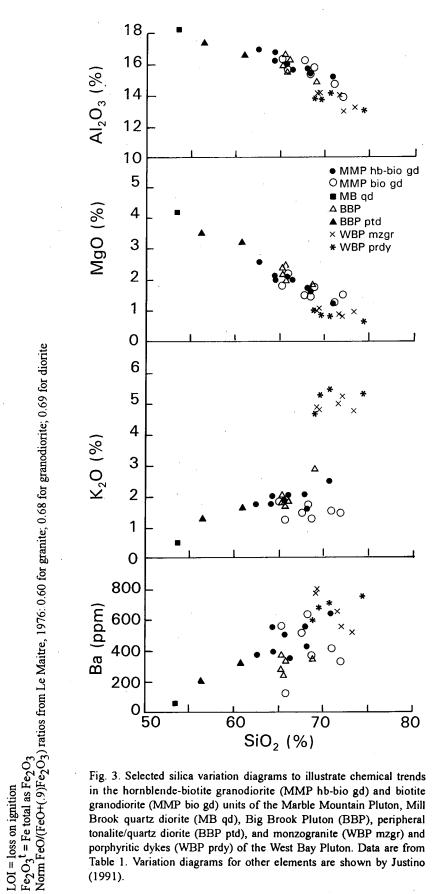


Fig. 3. Selected silica variation diagrams to illustrate chemical trends in the hornblende-biotite granodiorite (MMP hb-bio gd) and biotite granodiorite (MMP bio gd) units of the Marble Mountain Pluton, Mill Brook quartz diorite (MB qd), Big Brook Pluton (BBP), peripheral tonalite/quartz diorite (BBP ptd), and monzogranite (WBP mzgr) and porphyritic dykes (WBP prdy) of the West Bay Pluton. Data are from Table 1. Variation diagrams for other elements are shown by Justino (1991).

		ountain pluton s-biotite unit	Big Broo	k pluton	West Ba	ay pluton
Sample #	103	189	340	208	257	267
SiO_2 wt. %	62.59	65.60	65.33	68.86	69.52	72.13
REE (ppm)						
La	16.7	59.3	9.8	18.5	41	93.5
Ce	33	91	16	31	87	125
Nd	18	35	6	14	35	46
Sm	4.09	6.22	1.83	3.28	7.86	8.31
Eu	1.03	0.73	0.77	0.65	1.16	2.16
Тb	0.6	0.7	0.3	0.4	2.1	1.1
Yb	2.19	2.42	1.01	2.66	5.37	4.6
Lu	0.41	0.44	0.23	0.51	0.94	0.81
La/Yb	5.10	16.39	6.49	4.65	5.11	13.59
La/Sm	2.52	5.88	3.30	3.48	3.22	6.94
ТЪ/ҮЪ	1.16	1.22	1.26	0.64	1.65	1.01
Eu/Eu*	0.79	0.39	1.28	0.65	0.38	0.84

Table 2. Rare-earth element (REE) data for the Marble Mountain, Big Brook, and West Bay plutons

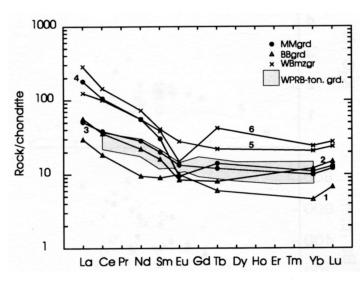


Fig. 4. Chondrite-normalized rare-earth element plot for samples from the Marble Mountain hornblende-biotite granodiorite (MMgrd), Big Brook granodiorite (BBgrd), and West Bay monzogranite (WBmzgr). Shaded field for tonalite and granodiorite from the western part of the Peninsular Ranges Batholith (WPRB) is from Gromet and Silver (1987). Chondrite normalizing values are from Wheatley and Rock (1988). Data are from Table 2; 1 = 340, 2 = 208, 3 = 103, 4 = 189, 5 = 257, 6 = 267.

Ti, Mn, P, Zr, Nb, and Y variations

Mass balance estimates implied minor magnetite, ilmenite, and apatite fractionation in all units (Table 3). Graphically, magnetite fractionation is difficult to assess relative to other Febearing phases. However, if plagioclase is a major fractionating phase, then the large decrease in FeOt+MgO (Fig. 5b) cannot be attributed solely to hornblende \pm biotite removal. MnO-TiO₂ plots (Fig. 5c, f) show that except for the Big Brook Pluton, the units display large decrease in TiO₂ relative to MnO. This implies some noticeable degree of biotite \pm Fe-Ti oxide fractionation. All units display decreasing P₂O₅ with increasing SiO₂, which implies apatite fractionation.

Zr, Nb, and Y are generally considered incompatible elements and hence are concentrated in residual magmas. The Big Brook Pluton is the only unit in which these elements increase with increasing SiO_2 . In both units of the Marble Mountain Pluton these elements display an initial slight increase and subsequent moderate decrease. The West Bay Pluton shows substantial decrease in Zr and Nb, and moderate decrease in Y, with increasing SiO₂. Using the work of Pearce and Norry (1979) on the variations of Zr, Y, and Nb in volcanic rocks, these trends are interpreted in the following manner: fractionation dominated by plagioclase and hornblende at a ratio of approximately 2:1, as in the Big Brook Pluton, concentrates these elements in the melt (trend 3, Pearce and Norry, 1979); fractionation dominated by plagioclase, hornblende, and biotite \pm zircon produces a decrease in all three elements (trend 5, Pearce and Norry, 1979).

Discussion

The major element and LIL variations observed in the Marble Mountain and Big Brook plutons can be modeled by liquid-solid fractionation processes involving the mineral phases estimated from mass balance calculations. Data from the Marble Mountain biotite granodiorite display the greatest amount of

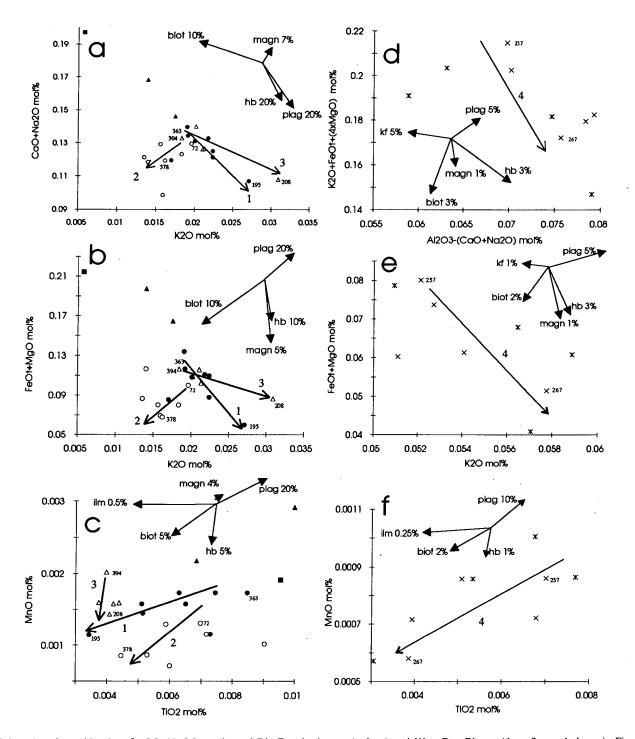


Fig. 5. Selected major oxide plots for Marble Mountain and Big Brook plutons (a, b, c) and West Bay Pluton (d, e, f); symbols as in Figure 2. Trends 1 (Marble Mountain hornblende-biotite granodiorite), 2 (Marble Mountain biotite granodiorite), 3 (Big Brook Pluton), and 4 (West Bay Pluton) are derived as explained in text. Calculated mineral fractionation trends are for the following mineral phases: plagioclase (plag), hornblende (hb), biotite (biot), magnetite (magn), ilmenite (ilm), and K-feldspar (kf), using compositions obtained by electron microprobe (Justino, 1991). Mineral fractionation trends apply strictly only to a single point: 363 for Marble Mountain and Big Brook plutons and 257 for West Bay Pluton. However, they do not change significantly for the restricted compositional variation in the samples of interest.

scatter, possibly reflecting incomplete separation of crystals and residual liquid. Alternatively, the biotite granodiorite is also the only unit with a large number of country rock xenoliths, and the higher degree of scatter may reflect contamination.

Major element variation in the West Bay monzogranite can be attributed to fractionation dominated by plagioclase and biotite and minor hornblende, magnetite, ilmenite and apatite. However, fractional crystallization cannot be distinguished from equilibrium fractionation (or partial melting) for a suite of rocks (a) that displays restricted compositional range (i.e., small degrees of fractionation), (b) for which partition coefficients are not well known, and (c) for which fractionating mafic and opaque phases are not adequately estimated. Hence, because of its restricted compositional range and felsic nature, it is un-

Unit:	Marble !	Mountain h	ornblende-bi	iotite granodio	orite		Unit:	Marble	Mountain b	oiotite granodi	orite		
Sample	Parent 363	Daughter 195	Calculated Daughter	Total Cumu 25%	late		Sample		Daughter 378	Calculated Daughter	Total Cumu 25%	late	
SiO2	65.88	71.95	71.31				SiO2	67.23	72.08	72.81			
TiO2	0.68	0.27	0.37	Mineral %		Ratios	TiO2	0.56	0.36	0.33	Mineral %		Ratios
A12O3	16.71	15.37	16.25			Х/Нь	A12O3	16.71	14.94	14.91			X/Biot
FeO	4.56	1.98	2.13	Plag	14.65		FeO	3.83	2.56	2.43	Plag	16.20	1.96
MnO	0.12	0.08	0.05	НЪ	7.12	1.00	MnO	0.09	0.06	0.04	НЬ	0.00	0.00
MgO	2.14	1.30	1.53	Biot	1.19	0.17	MgO	1.88	1.29	1.23	Biot	8.28	1.00
CaO	3.81	2.20	2.23	Apatite	0.26	0.04	CaO	3.28	2.82	2.51	Apatite	0.25	0.03
Na2O	4.11	4.21	3.89	Magnetite	1.23	0.17	Na2O	4.40	4.28	4.23	Magnetite	0.20	0.02
к20	1.80	2.55	2.15	Ilmenite	0.55	0.08	к20	1.85	1.52	1.40	Ilmenite	0.07	0.01
P2O5	0.18	0.08	0.10				P2O5	0.18	0.09	0.09			
Unit:	Big Broo	k granodio	rite	.			Unit:	West Ba	y monzogr	anite	· · ·		
	Parent	Daughter	Calculated	Total Cumu	late			Parent	Daughter	Calculated	Total Cumu	late	
Sample	394	208	Daughter	20%			Sample	257	267	Daughter	12%		
SiO2	67.19	70.10	70.73				SiO2	70.82	74.32	74.04			
TiO2	0.32	0.33	0.30	Mineral %		Ratios	TiO2	0.56	0.31	0.33	Mineral %		Ratios
A12O3	16.28	15.16	15.66			X/Hb	A12O3	14.33	13.37	13.58			X/Biot
FeO	3.98	3.19	3.20	Plag	12.50	1.80	FeO	3.78	2.20	2.21	Plag	7.56	2.79
MnO	0.14	0.10	0.08	НЪ	6.94	1.00	MnO	0.06	0.04	0.05	Нь	0.56	0.21
MgO	2.46	1.69	1.85	Biot	0.00	0.00	MgO	1.11	0.84	1.08	Biot	2.71	1.00
CaO	4.22	2.59	2.78	Apatite	0.10	0.01	CaO	1.01	0.41	0.31	Apatite	0.17	0.06
Na2O	3.57	3.85	3.24	Magnetite	0.40	0.06	Na2O	3.28	2.99	3.07	Magnetite	0.71	0.26
к20	1.73	2.91	2.09	Ilmenite	0.06	0.01	К2О	4.91	5.44	5.25	Ilmenite	0.29	0.11
P2O5	0.11	0.09	0.09				P2O5	0.14	0.07	0.08			

Table 3. Mass balance calculations for selected sample pairs in the Marble Mountain, Big Brook, and West Bay plutons

Mineral compositions were taken from microprobe data (Justino, 1991) or representative published data.

clear whether the samples of the West Bay monzogranite are related by fractional or equilibrium crystallization of plagioclase and biotite, or represent variable partial melting leaving a residue consisting primarily of plagioclase and biotite. In any case, the extensive alteration in the pluton indicates that caution should be used in interpreting chemical variations.

GRANITOID CLASSIFICATION AND TECTONIC SETTING

On an AFM diagram (Fig. 7), the Marble Mountain and Big Brook plutons have overlapping calc-alkalic trends, whereas the West Bay Pluton displays a separate trend at lower MgO content. The average $Al_2O_3/(CaO+Na_2O+K_2O)$ ratios in all three plutons are slightly more than 1 (Marble Mountain hornblende-biotite and biotite granodiorite units: 1.09 and 1.14, respectively; Big Brook Pluton: 1.08; West Bay Pluton and porphyry dykes: 1.18 and 1.13, respectively), and hence the plutons are weakly peraluminous. Although strongly peraluminous compositions are typical of S-type granitoid rocks (White and Chappell, 1983), many I-type granitoid rocks are weakly peraluminous and several mechanisms, other than sedimentary sources, have been suggested for their origin (e.g., Clarke, 1981).

The Marble Mountain and Big Brook plutons display petrographic features characteristically associated with I-type granitoid suites (White and Chappell, 1983; Whalen and Chappell, 1988), including a mafic mineral assemblage of biotite + hornblende or biotite alone, the accessory minerals magnetite, titanite and allanite, and the presence of hornblende-rich inclusions. They show major- and trace-element similarities to Cordilleran I-type suites, as exemplified by the Peninsular Ranges Batholith, rather than to Caledonian I-type suites such as those of the Caledonian and Lachlan fold belts; for example, low K₂O (Fig. 8) and low incompatible element (Pb, Rb, Th, U, K, La, Ce) contents (Fig. 9).

Classification of the West Bay Pluton is more difficult. Because mineralogical and chemical compositions of felsic granites of various types (I, S, and A) converge, they are difficult to separate or classify (e.g., Whalen et al., 1987). On a Na₂O versus K_2O diagram (Fig. 8), the West Bay samples plot closest to the average felsic S-type granite. However, the West Bay Pluton differs from S-type granitoid rocks in its mineralogical features, and also in its lower CaO, MgO, and Sr, and higher Ba and Ni contents. On diagrams devised by Whalen et al. (1987) to distinguish various felsic granite types (Fig. 10), the West Bay samples show a range of compositions from close to A-type to fractionated felsic granites and unfractionated granites. The West Bay Pluton is distinguished from average A-type granitoid rocks by its much lower Ga/Al ratio and Zr content and higher MgO, TiO₂, Ni and V contents. Overall, on the basis of its I-type mineralogy and felsic composition, the West Bay Pluton is clas-

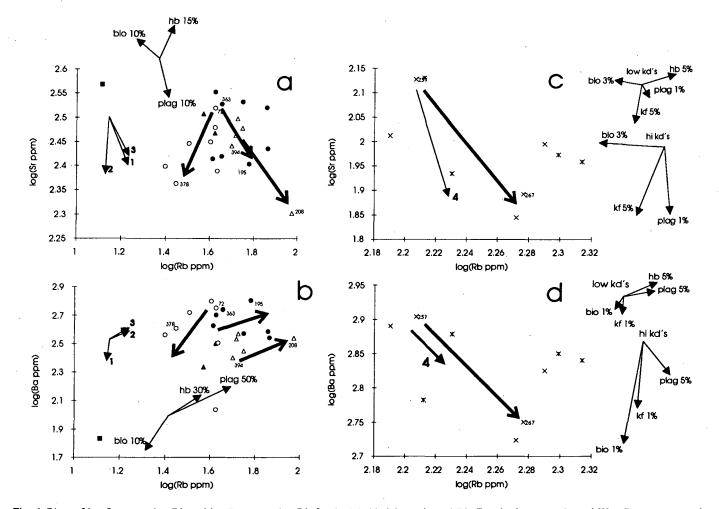


Fig. 6. Plots of log Sr versus log Rb and log Ba versus log Rb for the Marble Mountain and Big Brook plutons (a, b) and West Bay monzogranite and porphyry dykes (c, d); symbols as in Figure 2. Bold arrows are visually estimated trends for each unit, which generally follow the sample pairs of Figure 5. Arrows 1 to 4 are trends defined by mass balance mineral ratios from Table 3. Rayleigh mineral fractionation vectors for Marble Mountain and Big Brook plutons were constructed with intermediate partition coefficients from Whalen (1985), and for the West Bay Pluton with both high and low rhyolitic partition coefficients, from Nash and Crecraft (1985).

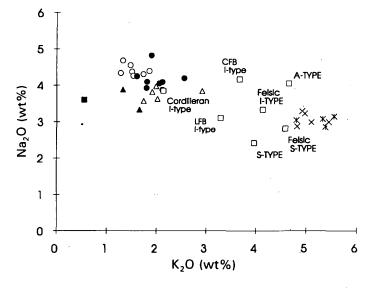


Fig. 7. AFM diagram for samples from the Marble Mountain, Big Brook, and West Bay plutons and associated minor plutons. Tholeiitic/calc-alkaline dividing line after Irvine and Baragar (1971).

sified as a "felsic I-type" granite. However, as will be shown, the pluton displays some characteristics which set it apart from typical felsic I-type suites.

Pearce *et al.* (1984) employed a Rb versus Y+Nb diagram to classify granites (that is, igneous plutonic rocks with greater than 5% modal quartz) according to tectonic setting (Fig. 11). Samples from the Marble Mountain and Big Brook plutons plot in the volcanic-arc granite field (Fig. 11a), in the same area as rocks from the western Peninsular Ranges Batholith and Jamaica (Fig. 11b). The western Peninsular Ranges Batholith is thought to represent the root zone of a primitive island arc built on oceanic lithosphere at a convergent plate margin (Silver and Chappell, 1988), and Jamaica is a mainly calc-alkalic oceanic arc (Pearce *et al.*, 1984). Samples from the West Bay Pluton straddle the volcanic-arc and within-plate granite fields (Fig. 11a). They plot in the same general area as the average felsic Itype granite, granite from an active continental margin (Chile), and average A-type granite (Fig. 11b).

In order to better interpret the chemical affinity and tectonic setting of the plutons, especially West Bay, an alternative diagram was devised using major element data from known

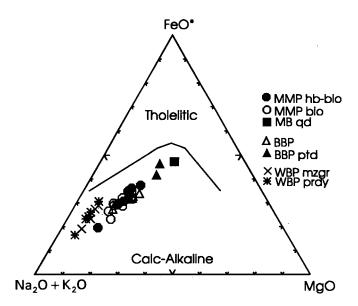


Fig. 8. Plot of Na₂O against K_2O for samples from the Marble Mountain, Big Brook, West Bay, and associated minor plutons, with symbols as in Figure 7. Average compositions of various granite types are indicated by open squares; Cordilleran I-type (Peninsular Ranges Batholith), LFB (Lachlan Fold Belt) I-type, and CFB (Caledonian Fold Belt) I-type averages are from Chappell and Stephens (1988); A-type, S-type, felsic I-type, and felsic S-type averages are from Whalen *et al.* (1987).

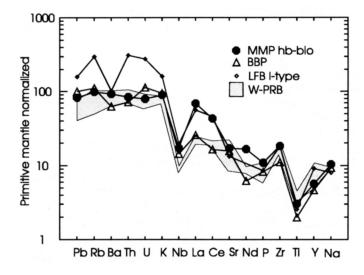


Fig. 9. Primitive mantle-normalized multi-element variation diagram, modified after Wyborn *et al.* (1992). MMP hb-bio is the average composition of the Marble Mountain hornblende-biotite granodiorite unit, n = 2 for La and Ce; n = 8 for all other elements. BBP is the average composition of the Big Brook Pluton (n = 2 for La and Ce; n = 5 for all other elements). LFB I-type is average Lachlan Fold Belt I-type granitoid after Whalen *et al.* (1987). W-PRB is the average of domains A, B, and C of Silver and Chappell (1988) in the Western Peninsular Ranges Batholith.

tectonic settings from Pearce *et al.* (1984). This K_2O -FcO*/MgO-CaO (KFC) diagram (Fig. 12) appears to be more effective in distinguishing syn- and post-collisional granites from other types than the Rb-(Y+Nb) diagram. However, because it involves a highly mobile element (K), the reliability of the diagram for altered rocks, such as those of the West Bay Pluton, is

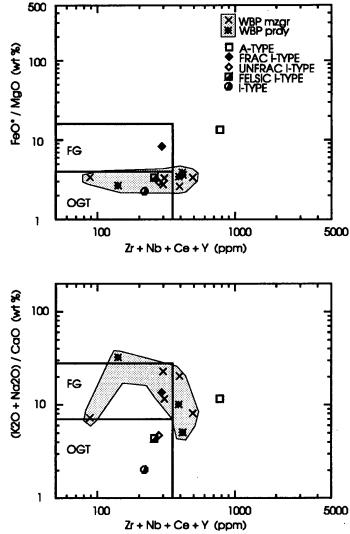


Fig. 10. Plots of Zr+Nb+Ce+Y versus FeO*/MgO and $(K_2O+Na_2O)/CaO$ for West Bay Pluton (WBP mzgr = monzogranite; WBP prdy = porphyry dykes) and average compositions of various granite types: average A-, I-, and felsic I-types from Whalen *et al.* (1987); unfractionated I-type and fractionated I-type from Chappell and White (1992). FG is field of fractionated felsic granites; OGT is field of unfractionated M-, I-, and S-type granites after Whalen *et al.* (1987). (Note: I-types are all from the Lachlan Fold Belt.)

uncertain. The West Bay samples plot away from both volcanic arc and within-plate granites, and closest to the field of synand post-collisional granites. They define a trend which is not like those of I-, S-, or A-type granites (Fig. 11c). In contrast, the Marble Mountain and Big Brook samples plot close to the Peninsular Ranges Batholith samples, on a trend toward the average I-type granite.

PETROGENESIS

Marble Mountain and Big Brook plutons

The Marble Mountain and Big Brook plutons display some chemical similarities to the Western Peninsular Ranges Batholith. In addition, REE patterns of these plutons are also similar (Fig. 4). Gromet and Silver (1987) concluded that the

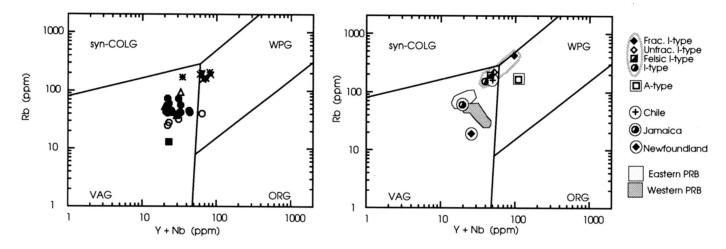


Fig. 11. Rb-(Y+Nb) tectonic setting discrimination diagram showing fields for syn-collisional (syn-COLG), volcanic arc (VAG), within plate (WPG), and ocean ridge (ORG) granites after Pearce *et al.* (1984). Samples plotted are (a) Marble Mountain, Big Brook, and West Bay plutons, symbols as in Figure 2, and (b) average compositions representing various granitoid types and tectonic settings: I-, felsic I-, and A-type from Whalen *et al.* (1987); unfractionated and fractionated I-type from Chappell and White (1992); oceanic, mainly tholeiitic arc (Newfoundland: SiO₂ = 69.5%); oceanic, mainly calc-alkaline arc (Jamaica: SiO₂ = 68.4%); active continental margin, calc-alkaline, high-K calc-alkaline to shoshonitic (Chile: SiO₂ = 74.5%) from Pearce *et al.* (1984); and continental margin, Eastern and Western Peninsular Ranges Batholith (PRB) from Silver and Chappell (1988). (Note: I-type averages are from the Lachlan Fold Belt.)

REE patterns and other geochemical features in the Western Peninsular Ranges Batholith indicate partial melting of a largely basaltic source with a plagioclase-rich (gabbroic) residual assemblage. Justino (1991) showed that partial melting of a mafic source leaving a granulite residue composed of 60% plagioclase and 40% clinopyroxene produces REE patterns with LREE enrichment and flat HREE similar to those of the Marble Mountain and Big Brook plutons. Hence, these plutons are interpreted to have been derived by partial melting of a largely basaltic source during subduction. However, it is unlikely that the Marble Mountain and Big Brook plutons were part of an island arc because of their association with paragneissic and platformal metasedimentary rocks. Instead, a primitive continental margin volcanic arc is more likely.

West Bay Pluton

The West Bay Pluton is unlikely to have been derived from a mafic parent magma because of the lack of chemical evidence for substantial fractionation of feldspars, mafic minerals, or Fe-Ti oxides. The apparently high Ni content of the pluton (17-40 ppm) is not consistent with fractional crystallization involving hornblende or Fe-Ti oxides from a mafic source such as average arc andesite, low-K andesite or high-K andesite, (Ni = 15 ppm, 18 ppm, and 3 ppm respectively; averages from Condie, 1989).

Major element trends in the West Bay Pluton differ from trends displayed by fractionated I- and S-type granites, which have been attributed to fractionation of feldspars (Chappell and White, 1992). In a KFC plot (Fig. 12c), the evolution of average I- and S-type granites to fractionated I- and S-type granites involves a sharp decrease in CaO and enrichment in FeO*/MgO with increasing SiO₂ content; in contrast, the West Bay Pluton displays enrichment in K₂O and decrease in FeO*/MgO with increasing SiO₂.

Justino (1991) speculated that the West Bay magma was

derived by a high degree of partial melting of a source with intermediate composition (SiO₂ = 66 wt. %; MgO, Na₂O, and K₂O contents similar to that of the West Bay Pluton; high Ba (~1000 ppm) and Ni (~45 ppm), and high Nb and Y contents. If such a large degree of partial melting could occur, it would produce magma similar in composition to the source. The major element composition of the West Bay Pluton, unlike that of fractionated I-type granites, is similar to crustal compositions (Fig. 12a, d). Hence, the West Bay Pluton may have originated by partial melting of largely crustal rocks, possibly leaving a residue of plagioclase and biotite. Paragneisses with only small amounts of K-feldspar have appreciable plagioclase and biotite as residue even after substantial melting (Winkler, 1979). Formation of the West Bay Pluton was most likely unrelated to subduction but instead may have been produced during adiabatic decompression in a period of rapid uplift and erosion, in a post-tectonic setting.

CONCLUSIONS

The Marble Mountain and Big Brook hornblende-biotite tonalite to granodiorite plutons display typical I-type petrology and calc-alkaline affinity, and show major and trace element similarities to Cordilleran I-type suites, as exemplified by the Peninsular Ranges Batholith (PRB). Major and trace element variations in these plutons can be modeled by liquid-solid fractionation dominated by plagioclase and hornblende \pm biotite. The plutons are interpreted to have formed at a convergent plate margin, and to represent the root zone of a primitive volcanic arc. This model for petrogenesis and tectonic setting is similar to that interpreted by Farrow and Barr (1992) for dioritic to granodioritic plutons of similar age elsewhere in the Bras d'Or terrane.

In contrast, the West Bay Pluton is a highly altered, megacrystic monzogranite. It displays affinities with felsic Itype granites. However, some major and trace element trends in

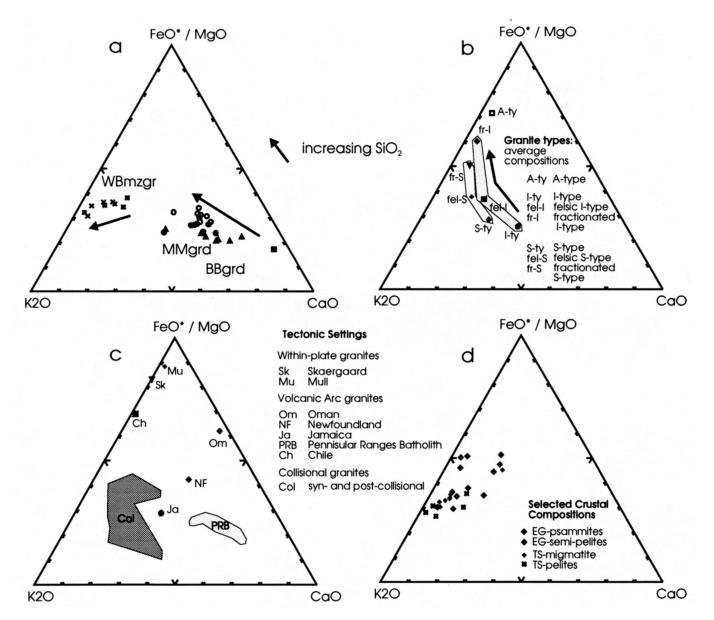


Fig. 12. K₂O-FeO*(total)/MgO-CaO plots. (a) Marble Mountain (MMgrd) and Big Brook (BBgrd), and West Bay (WBmzgr) plutons, with symbols as in Figure 2. (b) average compositions of I-, felsic I-, S-, felsic S-, and A-type granites from Whalen *et al.* (1987); fractionated I- and S-type granites from Chappell and White (1992). (c) granitoid rocks from various tectonic settings, from Pearce *et al.* (1984), except PRB from Silver and Chappell (1988). (d) selected crustal compositions: psammitic and semi-pelitic units of the Proterozoic Erris Group (EG), from Winchester and Max (1989); pelitic and migmatitic compositions of the Trois Seigneurs Massif (TS), from Wickham (1987).

the West Bay Pluton are distinct from those exhibited by felsic I-type granites. They may indicate derivation by a high degree of partial melting of an intermediate crustal composition, leaving a residue consisting of primarily plagioclase and biotite. Tectonic setting of the pluton is unclear but its petrologic characteristics combined with the lack of co-genetic, compositionally expanded granitoid units indicate emplacement in a postorogenic setting. The age of the West Bay Pluton is unknown, but petrological features indicate that it is similar to the ca. 495 granites of the Bras d'Or terrane such as Kellys Mountain Leucogranite (Barr, 1990; Barr *et al.*, 1990; Justino, 1991). If so, then it formed 60 to 70 Ma after the subduction-related ca. 565 to 555 Ma plutons of the Bras d'Or terrane, and by the definition of Rodgers and Greenberg (1990), could be classified as a post-orogenic granite.

ACKNOWLEDGEMENTS

This paper is derived mainly from the senior author's M.Sc. thesis project. It was funded by Acadia University graduate fellowships, by research grants to S.M. Barr from the Natural Sciences and Engineering Research Council, and by the Mineral Resources Division of the Geological Survey of Canada through the Canada - Nova Scotia Mineral Development Agreement 1984-89. We thank A.L. Sangster for his support and continuing interest in the North Mountain area. We thank journal reviewers A. Kerr and J. Whalen for their helpful comments which led to significant improvements in the manuscript.

- BARR, S.M. 1990. Granitoid rocks and terrane characterization: an example from the Northern Appalachian Orogen. Geological Journal, 25, pp. 295-304.
- BARR, S.M. and RAESIDE, R.P. 1989. Tectono-stratigraphic terranes in Cape Breton Island, Nova Scotia: Implications for the configuration of the northern Appalachian orogen. Geology, 17, pp. 822-825.
- BARR, S.M., DUNNING, G.R., RAESIDE, R.P., and JAMIESON, R.A. 1990. Contrasting U-Pb ages from plutons in the Bras d'Or and Mira terranes of Cape Breton Island, Nova Scotia. Canadian Journal of Earth Sciences, 27, pp. 1200-1208.
- CARTEN, R.B. 1986. Sodium-calcium metasomatism: chemical, temporal, and spatial relationships at the Yerington, Nevada, porphyry copper deposit. Economic Geology, 81, pp. 1495-1519.
- CHAPPELL, B.W. and STEPHENS, W.E. 1988. Origin of infracrustal (Itype) granite magmas. Transactions of the Royal Society of Edinburgh, Earth Sciences, 79, pp. 71-86.
- CHAPPELL, B.W. and WHITE, A.J.R. 1992. I- and S-type granites in the Lachlan Fold Belt. In The Second Hutton Symposium on the Origin of Granites and Related Rocks. Edited by P.E. Brown and B.W. Chappell. The Geological Society of America, Special Paper 272, pp. 1-26.
- CHATTERJEE, A.K. 1980. Mineralization and associated wall rock alteration in the George River Group, Cape Breton Island, Nova Scotia. Unpublished Ph.D. thesis, Dalhousie University, Halifax, Canada, 197 p.
- CLARKE, D.B. 1981. The mineralogy of peraluminous granites: a review. Canadian Mineralogist, 19, pp. 3-17.
- CONDIE, K.C. 1989. Plate Tectonics and Crustal Evolution. Pergamon Press, Oxford, 476 p.
- DUNNING, G.R., BARR, S.M., RAESIDE, R.P., and JAMIESON, R.A. 1990. U-Pb zircon, titanite, and monazite ages in the Bras d'Or and Aspy terranes of Cape Breton Island, Nova Scotia: implications for magmatic and metamorphic history. Geological Society of America Bulletin, 101, pp. 322-330.
- FARROW, C.E.G. and BARR, S.M. 1992. Petrology of high-Al-hornblendeand magmatic-epidote-bearing plutons in the southeastern Cape Breton Highlands, Nova Scotia. Canadian Mineralogist, 30, pp. 377-393.
- FLETCHER, H. 1881. Report on Surveys in Richmond, Inverness, Guysborough and Antigonish Counties, Nova Scotia. Geological Survey of Canada, Report of Progress 1879-80, Part F, 125 p.
- GROMET, L.P. and SILVER, L.T. 1987. REE variations across the Peninsular Ranges batholith: implications for batholithic petrogenesis and crustal growth in magmatic arcs. Journal of Petrology, 28, pp. 75-125.
- GUERNSEY, T.D. 1928. The geology of North Mountain, Cape Breton. Geological Survey of Canada, Summary Report 1927, Part C, pp. 47-82.
- IRVINE, T.N. and BARAGAR, W.R.A. 1971. A guide to the chemical classification of the common volcanic rocks. Canadian Journal of Earth Sciences, 8, pp. 523-548.
- JUSTINO, M.F. 1991. Geology and petrogenesis of granitoid rocks in the North Mountain area, southwestern Cape Breton Island, Nova Scotia. Unpublished M.Sc. thesis, Acadia University, Wolfville,
- Nova Scotia, 336 p. KELLEY, D.G. 1967. Baddeck and Whycocomagh Map-Areas. Geologi-
- cal Survey of Canada, Memoir 351, 65 p.
- KEPPIE, J.D., DALLMEYER, R.D., and MURPHY, J.B. 1990. Tectonic implications of ⁴⁰Ar/³⁹Ar hornblende ages from late Proterozoic-Cambrian plutons in the Avalon Composite Terrane, Nova Scotia, Canada. Geological Society of America Bulletin, 120, pp. 516-528.
- KEPPIE, J.D., NANCE, R.D., MURPHY, J.B., and DOSTAL, J. 1991. North-

ern Appalachians: Avalon and meguma terranes. In The West African Orogens and Circum-Atlantic Correlatives. Edited by R.D. Dallmeyer and J.P. Laroche. Springer-Verlag, Berlin, pp. 315-333.

- Le MAITRE, R.W. 1976. The chemical variability of some igneous rocks. Journal of Petrology, 17, Part 4, pp. 589-637.
- McCARTHY, T.S. and GROVES, D.I. 1979. The Blue Tier Batholith, northeastern Tasmania. Contributions to Mineralogy and Petrology, 71, pp. 193-209.
- MILLIGAN, G.C. 1970. Geology of the George River Series, Cape Breton. Nova Scotia Department of Mines, Memoir 7, 111 p.
- NASH, W.P. and CRECRAFT, H.R. 1985. Partition coefficients for trace elements in silicic magmas. Geochimica et Cosmochimica Acta, 49, pp. 2309-2322.
- PEARCE, J.A., HARRIS, N.B., and TINDLE, A.G. 1984. Trace element discrimination diagrams for the tectonic interpretation of granitic rocks. Journal of Petrology, 25, pp. 956-983.
- PEARCE, J.A. and NORRY, M.J. 1979. Petrogenetic implications of Ti, Zr, Y, and Nb variations in volcanic rocks. Contributions to Mineralogy and Petrology, 69, pp. 33-47
- RAESIDE, R.P. and BARR, S.M. 1990. Geology and tectonic development of the Bras d'Or suspect terrane, Cape Breton Island, Nova Scotia. Canadian Journal of Earth Sciences, 27, pp. 1371-1381.
- RODGERS, J.J. and GREENBERG, J.K. 1990. Late-orogenic, post-orogenic, and anorogenic granites: distinction by major-element and traceelement chemistry and possible origins. Journal of Geology, 98, pp. 291-309.
- SANGSTER, A.L., JUSTINO, M.F., and THORPE, R.I. 1990a. Metallogeny of the Proterozoic marble-hosted zinc occurrences at Lime Hill and Meat Cove, Cape Breton Island, Nova Scotia. *In Mineral Deposit* Studies in Nova Scotia, Volume 1. *Edited by* A.L. Sangster. Geological Survey of Canada, Paper 90-8, pp. 31-66.
- SANGSTER, A.L., HUNT, P.A., and MORTENSEN, J.K. 1990. U-Pb geochronology of the Lime Hill gneissic complex, Cape Breton Island, Nova Scotia. Atlantic Geology, 26, pp. 229-236.
- SILVER, L.T. and CHAPPELL, B.W. 1988. The Peninsular Ranges Batholith: an insight into the evolution of the Cordilleran batholiths of southwestern North America. *In* The Origin of Granites; A Symposium. Transactions of the Royal Society of Edinburgh, Earth Sciences, 79, pp. 105-121.
- STRECKEISEN, A. 1976. To each plutonic rock its proper name. Earth-Science Reviews, 12, pp. 1-33.
- TINDLE, A.G. and PEARCE, J.A. 1981. Petrogenetic modelling of in situ fractional crystallization in zoned Loch Doon pluton, Scotland. Contributions to Mineralogy and Petrology, 78, pp. 196-207.
- WHALEN, J.B. 1985. Geochemistry of an Island-Arc Plutonic Suite: the Uasilau-Yau Yau Intrusive Complex, New Britain. P.N.G. Journal of Petrology, 26, pp. 603-632.
- WHALEN, J.B. and CHAPPELL, B.W. 1988. Opaque mineralogy and mafic mineral chemistry of I-type and S-type granites of the Lachlan fold belt, southeast Australia. American Mineralogist, 73, pp. 281-296.
- WHALEN, J.B., CURRIE, K.L., and CHAPPELL, B.W. 1987. A- type granites: geochemical characteristics, discrimination and petrogenesis. Contributions to Mineralogy and Petrology, 95, pp. 407-419.
- WHEATLEY, M. and ROCK, N.M.S. 1988. A Macintosh program to generate normalized multi-element "spidergrams". American Mineralogist, 73, pp. 919-921.
- WHITE, A.J.R. and CHAPPELL, B.W. 1983. Granitoid types and their distribution in the Lachlan Fold Belt, southeastern Australia. Geological Society of America, Memoir 159, pp. 21-34.
- WICKHAM, S. 1987. Crustal anatexis and granite petrogenesis during low-pressure regional metamorphism: the Trois Seigneurs Massif, Pyrenees, France. Journal of Petrology, 28, pp. 127-169.

- WINCHESTER, J.A. and MAX, M. 1989. Tectonic setting discrimination in clastic sequences: an example from the late Proterozoic Erris group. Precambrian Research, 45, pp. 191-201.
- WINKLER, H.G.F. 1979. Petrogenesis of Metamorphic Rocks. Springer-Verlag, New York, 348 p.
- WYBORN, L.A.I., WYBORN, D., WARREN, R.G., and DRUMMOND, B.J. 1992. Proterozoic granite types in Australia: implications for lower crust

composition, structure, and evolution. *In* The Second Hutton Symposium on the Origin of Granites and Related Rocks. *Edited by* P.E. Brown and B.W. Chappell. The Geological Society of America, Special Paper 272, pp. 201-209.