Late Carboniferous Tectonostratigraphy in the Avalon Terrane of Southern New Brunswick

R. Damian Nance
Department of Geological Sciences
Ohio University, Athens, Ohio 45701

Development of the basement-involved, fold-thrust belt in coastal southern New Brunswick is attributed to dextral transpression associated with regional, Carboniferous strike-slip displacements. In the vicinity of Saint John, deformation strongly influenced Westphalian sedimentation in the penecontemporaneous Lancaster and Balls Lake Formations and reflects sustained NW-SK shortening that coincides with a major compressive bend in the E-W, Cobequid-Chedabucto fault system which records significant, right-lateral Pennsylvanian displacement.

Purple conglomerates and lithic wackes of the Balls Lake Formation record syntectonic, NW-progradation of an alluvial fan in response to the uplift of a source to the SK and display facies depicting proximal to mid-fan, mid-fan, and distal settings. Locally interfingering and laterally equivalent, grey lithic arenites of the Westphalian Lancaster Formation are the product of major, NE- flowing, meandering streams partially influenced by the prograding distal fan.

Initial deformation (D_1) produced NW-directed, basement-involved thrusts that structurally invert regional stratigraphy. Associated lower greenschist facies metamorphism accompanied development of a widespread, SK-dipping fabric (S_1) , variably expressed as a slaty cleavage, protomylonitic solution cleavage and orthomylonitic foliation. The fabric locally bears a strong but variably oriented mineral lineation (L_1) and is axial planar to NW-vergent, isoclinal microfolds and regional overturned structures (F_1) that plunge gently NK and SW. Renewed thrusting (D_2) and backthrusting (D_3) produced conjugate fold sets coaxial with F_1 that verge both NW (F_2) and SK (F_3) . Associated axial planar crenulation cleavages $(S_2$ and $S_3)$ overprint S_1 and dip SK and NW respectively.

On-strike variations in deformational style and timing, coupled with the presence of steeply dipping, en echelon zones of intense deformation, suggest the fold-thrust belt is segmented by right-stepping, convergent wrench faults synthetic to the deeply listric, Cobequid-Chedabucto system. These faults may shallow into thrusts to form positive flower structures, and locally terminate in thrusts associated with anomalous NW-SE trends in D_1 and D_2 . Thrust uplift in response to transpression on locally downward-steepening, en echelon faults subparallel to the Fundy shore is proposed to account for the source area of the syntectonic Balls Lake fan. Further displacement and telescoping resulted in structural inversion of regional stratigraphy and deposition of the Balls Lake and Lancaster Formations in advance of an overriding allochthon to the south.

On impute le développement d'une zone orogénique chevauchante solidaire du socle au littoral du Nouveau-Brunswick méridional à une transpression dextre accompagnée de décrochements régionaux carbonifères. Près de Saint John, la déformation, qui a fortement marqué la sédimentation westphalienne dans les formations synchrones de Lancaster et de Balls Lake, provient d'un raccourcissement soutenu NW-SE ayant coïncidé avec un important coude en compression dans le système de failles E-W de Cobequid-Chedabucto. Ce dernier représente un coulissage à droite de grande valeur d'âge pennsylvanien.

Les poudingues pourpres et les wackes lithiques de la Formation de Balls Lake soulignent la progradation syntectonique NW d'un cône de déjection et traduisent la

proximité de reliefs émergés au SE; les faciés témoignent de régimes proximaux à milieux de cône, de milieux de cône, et distaux. Les arenites lithiques grises de la Formation de Lancaster, du Westphalien, en sont l'équivalent latéral et s'y interdigitent par endroits. Elles sont, pour leur part, le produit de grands cours d'eau à méandres coulant vers le NE sous l'influence partielle du cône distal progradant.

Des nappes de socle de direction NW inversent structuralement la stratigraphie régionale et témoignent d'une déformation initiale (D_1) . Le développement largement répandu d'une fabrique (S_1) , pentée SE et prenant l'aspect variable d'un clivage ardoisier, d'un clivage sous solution protomylonitique et d'une foliation orthomylonitique, fut accompagné d'un métamorphisme dans le faciés schistes verts inférieur. Localement, la fabrique acquiert une linéation (L_1) forte mais variable, soulignée par l'orientation de minéraux dans le plan axial de microplis isoclinaux à vergence NW et de structures régionales retournées (F_1) qui plongent gentiment vers le NE et le SW. S'y associent des clivages de crénulation de plan axial $(S_2$ et $S_3)$, pentés respectivement SE et NW, qui se superposent sur S_1 .

Des variations longitudinales dans le style et l'époque de la déformation, couplées à la présence de zones intensément déformées, en échelon et fortement pentées, suggérent que la zone orogénique chevauchante est scindée par des décrochements verticaux décalés à droite, qui convergent et sont, eux-mêmes, synthétiques du système fortement listrique de Cobequid-Chedabucto. Ces failles se couchent vers la surface pour devenir des chevauchements qui engendrent des structures en fleur positives; elles s'estompent par endroits en des chevauchements associés aux orientations anormales NW-SE dans D₁ et D₂. On explique la source du cône syntectonique de Balls Lake par la surrection des paquets chevauchants sous le jeu en transpression de failles en échelon subparallèles à la côte de Fundy et dont les pendages se redressent localement vers le bas. Un déplacement et un télescopage supplémentaires résultèrent en une inversion structurale de la stratigraphie régionale et en la déposition des formations de Balls Lake et de Lancaster en avant du terrain charrié plus au Sud.

[Traduit par le journal]

INTRODUCTION

The southeastern margin of the Avalon terrane in southern New Brunswick forms a narrow, basement-involved, fold-thrust belt that trends northeast and broadly parallels the northern shore of the Bay of Fundy 1). Variously termed "Maritime Disturbance" (Poole 1967). "Fundy Zone" Cataclastic (Ruitenberg et al. 1973) and the "Variscan Front" (Rast and Grant 1973). the thrust belt is the product of Carboniferous compressive deformation in contrast with the regional strike-slip faulting that is the dominant late Paleozoic structural style in Maritime Carboniferous deformation in much of the Maritimes reflects mainly movements on major wrench structures (Keppie 1982; Rast 1984), and resulted in the development of pull-apart basins recorded in peneconsedimentation temporaneous (Bradley 1982; Yeo and Ruixing 1986). However, in southern New Brunswick the relationship of sedimentation to Carboniferous tectonics is less clear as the region has been interpreted as a major over—thrust terrain in which Carboniferous sedimentary rocks formed entirely allochthonous members of the overriding plate (Rast et al. 1978). The tectonostratigraphy of the fold—thrust belt and its relationship to regional strike—slip faulting have consequently remained uncertain.

However, Plint and van de Poll (1982, 1984) and Currie and Nance (1983) have recently shown that late Carboniferous sedimentary rocks within the fold-thrust belt are, in part, autochthonous and have proposed they record syntectonic alluvial fan and fluvial sedimentation. developed in response to the uplift and late Carboniferous emplacement of thrust sheets. Mosher and Rast (1984) have further suggested that development of the overthrust terrain reflects termination of the Cobequid-Chedabucto fault system of Nova Scotia, on which some 165 km of dextral displacement was accommodated in the mid-Pennsylvanian and Permian (Keppie 1982).

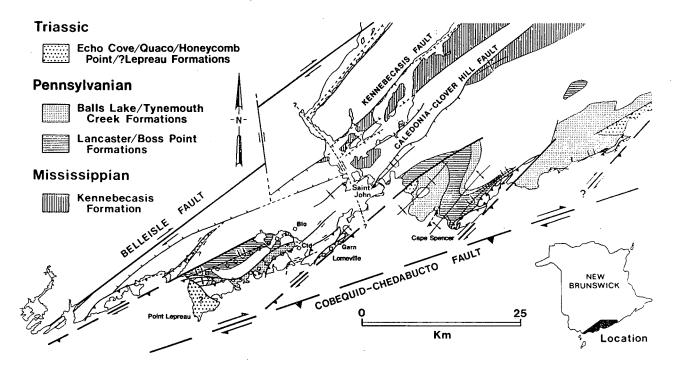


Fig. 1. Geologic sketch map of late Carboniferous fold-thrust belt in southern New Brunswick (modified after Hayes and Howell 1937; Alcock 1938; Rast et al. 1978; Wardle 1978; Ruitenberg et al. 1979; Plint and van de Poll 1982,1984; Currie and Nance 1983; Currie 1984, 1986; McCutcheon 1984; McCutcheon and Ruitenberg 1984; Mosher and Rast 1984; Parker 1984; Ruitenberg 1984; Nance and Warner 1986; and others). Biotite (Bio), chloritoid (Ctd) and garnet (Garn) isograds from Mosher and Rast (1984).

A detailed history of late Carboniferous deposition and deformation is recorded in Pennsylvanian sedimentary within the fold-thrust belt. Southeast of Saint John (Fig. 1), these straddle a major structural front along which mildly deformed and essentially autochthonous units to the north are overthrust by their polydeformed stratigraphic equivalents to the south. depositional record preserved within autochthon (Caudill and the coupled with the structural 1986). recorded in the allochthon history (Nance and Warner 1986), support a syntectonic, alluvial fan to fluvial setting that developed in response to tectonic uplift along the present Fundy shore during a Westphalian phase of transpression on the offshore Cobequid-Chedabucto fault system (Nance 1986).

STRATIGRAPHY AND GEOLOGIC SETTING

Carboniferous sedimentary rocks in the vicinity of Saint John are tradi-

tionally subdivided into two distinct packages (Fig. 1). Late Devonian to Mississippian redbeds of Kennebecasis Formation pre-date, are largely unaffected by, late Carboniferous deformation and record local, graben-fill alluvial sedimentation developed in response to normal movements through-going faults. In on major. contrast, clastic rocks of the Pennsylvanian Lancaster and Balls Lake Formations, and the lithologically correlative Boss Point and Tynemouth Creek Formations to the northeast (Plint and van de Poll 1982, 1984), were deposited penecontemporaneously with the development of the fold-thrust belt and are locally intensely deformed.

Within the mildly deformed autochthon (Caudill and Nance 1986) southeast of Saint John (Fig. 2), the Balls Lake Formation comprises greyish purple lithic wackes containing subrounded pebbles and thin conglomeratic horizons; similarly coloured, moderately sorted, bimodal and polymict orthocon-

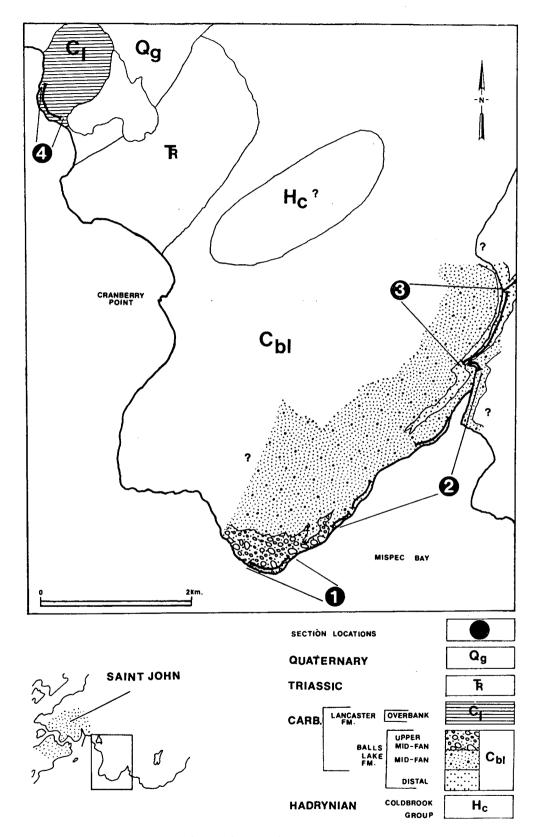


Fig. 2. Simplified geological map of autochthonous Lancaster and Balls Lake Formations southeast of Saint John illustrating facies distribution and field location of synoptic stratigraphic sections shown in Figure 4 (after Caudill and Nance 1986).

glomerates; red to greyish red, unsorted, polymict and polymodal paraconglomerates: and occasional red siltstones. The formation attains a maximum estimated thickness of 200 m but thins northwestward to a few metres near Saint John (Currie and Nance 1983). contrast. the Lancaster Formation. which attains a maximum thickness excess of 400 m, consists of grey greyish brown, lithic arenites with occasional thin conglomeratic pebble lags; common grey-green siltstones; and grey to dark grey shales. Poorly preplant fragments within served shales have been locally assigned to the Westphalian B (Stopes 1914) and Westphalian C (N. Rast, pers. comm. 1985) and probably span the interval The Lancaster Form-Westphalian A-C. ation conformably overlies and, locally, may underlie the Balls Lake Formation while vertical and lateral transitions from typical Balls Lake lithologies to grey-green units similar to those of the Lancaster Formation suggest lateral equivalence of the two units in some areas. An early Westphalian age for the unfossiliferous Balls Lake Formation therefore seems probable. Locally, both formations rest unconformably on Eocambrian feldspathic sandstones, volcanogenic conglomerates, felsic tuffs and basalt flows that overlie the late Precambrian Coldbrook Group (Currie 1984: Tanoli et al. 1985).

Further south, late Carboniferous deformation in parautochthonous units of the Balls Lake and Lancaster Formations progressively intensifies towards Cape Spencer (Fig. 3) where they are overthrust by allochthonous volcanosedimentary units and the Cape Spencer granite (Nance and Warner 1986). iably deformed, purple to green polymict conglomerates, lithic wackes. siltstones and shales, traditionally assigned to the Balls Lake Formation. closely resemble the midof the autochthon desfan facies cribed by Caudill and Nance (1986) and are associated with pale green calcareous siltstones similar to their distal fan facies. Stratigraphically and/or structurally overlying grey to tan, cross-bedded lithic and quartz arenites, thin pebble conglomerates, and locally plant-bearing black shales are assigned to the Lancaster Formation.

At Ploughshare Rock (Fig. 3), the Lancaster Formation is itself overthrust by strongly deformed, clastic and volcanogenic sedimentary rocks that tectonically overlain by metavolcanic rocks. The sedimentary unit comprises green calcareous siltstones. purple sandstones and green to pink, volcanogenic chlorite-calcite schists. The predominantly volcanic succession includes grey-green volcanogenic sandstones and siltstones, epidotized intermediate to basic volcanics, fragpyroclastics and mental occasional green laharic conglomerates. A1though clearly older than the Balls Lake Formation, to which they contribute clasts, the age of these units is un-The volcanic succession has traditionally been assigned to the West Beach Formation of presumed Carboniferous age (Hayes and Howell 1937; Alcock 1938), whereas the sedimentary unit has been assigned to both the West Beach (Hayes and Howell 1937) and Balls Lake Formations (Alcock 1937; Ruitenberg et 1979; Parker 1984). However, both units most closely resemble the Eocambrian succession and late Hadrynian Coldbrook Group (Currie and Nance 1983: Ruitenberg 1984) which unconformably underlie the Balls Lake and Lancaster Formations further north (Currie 1984; Tanoli et al. 1985).

Extending northeastward from Cape Spencer (Fig. 3) are a series of orthomylonitic granitoid and quartz dioritic klippen that occupy the structurally highest position within the allochthon and collectively constitute the Cape Spencer granite. A late Hadrynian age this granite, which is separated for tectonically from the underlying volcano-sedimentary assemblage by a prominent mylonitic thrust surface, is supported by textural and compositional similarities to Hadrynian plutons north of the fold-thrust belt (Wardle 1978;

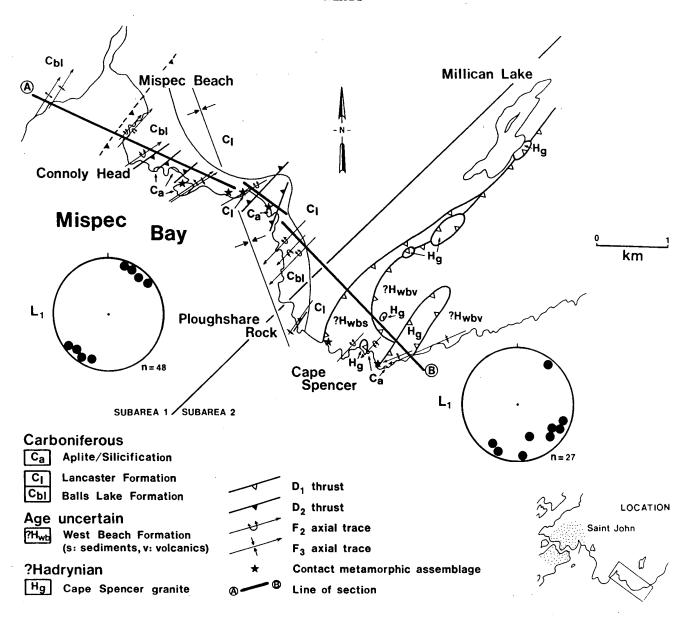


Fig. 3. Structural sketch map of parautochthonous and allochthonous units and L_1 lineation orientations on the eastern shore of Mispec Bay (after Nance and Warner 1986).

Currie et al. 1981).

The Cape Spencer granite and sedimentary rocks of the volcanosedimentary unit and the Balls Lake Formation are locally invaded by small, sill-like masses of ?aplite and minor felsic dikes that appear to be associated with retrogressed chlorite-?andalusite spots which also occur within the Lancaster Formation. Development of these enigmatic bodies is associated with intense wall-rock silicification and is demonstrably syntectonic with respect to Carboniferous deformation as both aplites and their possible contact metamorphic or metasomatic assemblages cross—cut the principal (S1) deformational fabric of their host rocks, but are themselves folded by later (D2 and D3) stages of deformation (Warner 1985).

SEDIMENTOLOGY AND DEPOSITIONAL SETTING

Balls Lake Formation

North of Mispec Bay (Fig. 2) mildly deformed and essentially autochthonous units of the Balls Lake Formation have been interpreted to be the product of a northwestward-prograding alluvial fan (Caudill and Nance 1986). proximal portions of the fan (Section 1; Fig. 4) display braided stream deposits interbedded with subaerial deb-Braided sequences comprise erosively based, channel-fill deposits clast-supported which conglomerates fine upwards into coarse, large-scale, trough-cross-bedded sandstones. In contrast, debris flows form unusually coarse, unsorted and matrixsupported, polymict conglomerates of broadly tabular geometry. They are ungraded, devoid of current stratification, and exhibit textural inversion whereby contained pebbles display significantly greater degree of rounding than larger cobbles and boulder-sized clasts. These larger clasts are predominantly calcareous, cross-bedded sandstones lithologically similar to interbeds of fluvial origin and suggest that the debris flows originated on the contemporary fan surface. Despite the lack of current stratification, these intraclasts further display strong cleavage-parallel alignment that is absent in pebbles of older lithologies. As features indicative of intraclast rotation are absent. alignment of the flattened clasts occurred prior to conglomerate lithification and hence provides evidence that Carboniferous deformation was broadly syndepositional (Caudill and Nance 1986).

In the mid-fan region (Section 2; 4), bed thickness decreases, de-Fig. bris flows are absent, and the succession is dominated by braided fluvial deposits similar to, but thinner than, those of more proximal settings. via1 conglomerates interbedded with thin fining-upward sequences display horizontal to very low angle stratification and are associated with peripheral sandstone wedges resembling modern bar deposits (Rust 1972). Lateralextensive and parallel-laminated sandstones recording sheet-flood deposition predominate down section.

As distal reaches of the fan are

approached (Section 3; Fig. 4), bed thicknesses further decrease, the proportion of siltstone and shale increases, and the succession becomes dominated by laterally extensive, greysandstones interbedded finer-grained overbank deposits. tabular and low-relief, erosively based sandstones are attributed to channel deposition within a small meandering stream network draining the fan toe. Here stream-bank stability and floodplain development was fostered by the baffling effect of plant growth and resulted in more sinuous channels than those typical of braided river systems (Caudill and Nance 1986).

Paleocurrent directions within the Balls Lake Formation, based on foreset inclination of trough cross-beds, display a radial dispersal pattern typical of alluvial fans (Bull 1972) and indicate northwestward paleoflow consistent with a source area to the southeast (Caudill and Nance 1986).

Lancaster Formation

The Lancaster Formation is largely the product of a major, northeasterly flowing, meandering stream system (van de Poll 1970) that drained the basin into which the Balls Lake fan prograded. However, in the vicinity of the fan toe, overbank sediments of the Lancaster Formation are influenced by the distal stream network of the Balls Lake fan. Adjacent to the fan (Section 4: Fig. 4), small meandering channelfill deposits, comprising pebble conglomerates with shale rip-ups that fine upwards to parallel-laminated trough cross-bedded sandstones. incised into floodplain shales containing mud cracks and Westphalian plant However, paleocurrent difragments. rections showing a somewhat greater dispersion than those of the Balls Lake Formation are predominantly westward for these channel deposits (Caudill and Nance 1986) suggesting that they are the product of small meandering streams that drained the Balls Lake fan onto the floodplain of the Lancaster fluvial

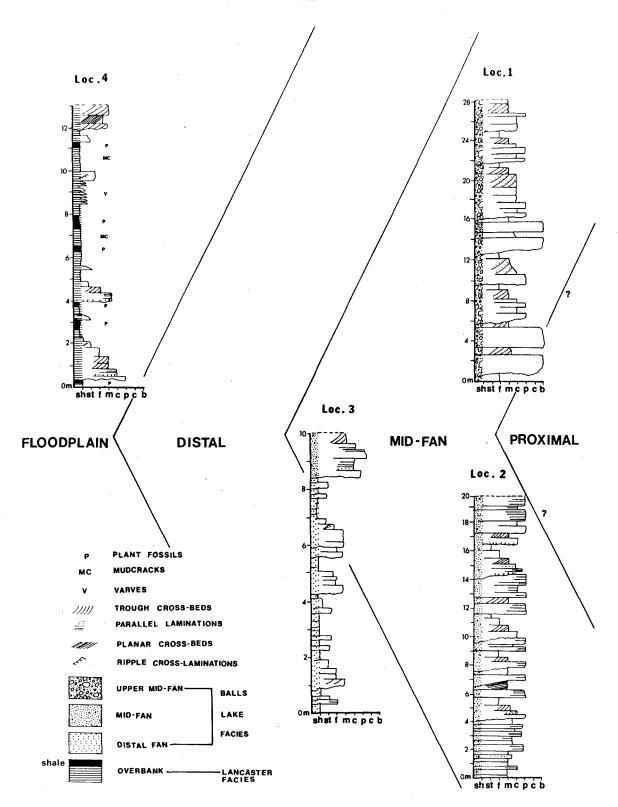


Fig. 4. Correlation of synoptic stratigraphic sections for the Balls Lake and Lancaster Formations showing vertical facies distribution suggesting fan progradation. See Figure 2 for section locations (after Caudill and Nance 1986).

system. Distinctly finer, parallellaminated, trough and planar crossbedded sandstones toward the top of the section are attributed to stream deposition on an encroaching Lancaster floodplain at progressively greater distances from the receding fan toe.

Depositional Model

Caudill and Nance (1986) have interpreted the Balls Lake Formation in

terms of a simple alluvial fan model 5) in which braided streams of the mid fan are associated with debris flows derived from steeper portions of the proximal fan and give way distally to rapidly migrating streams. streams eventually meander distal across the floodplain of the Lancaster fluvial system where they locally influence sedimentation that was primarily controlled by flooding of major, northeast-flowing streams. Fluctua-

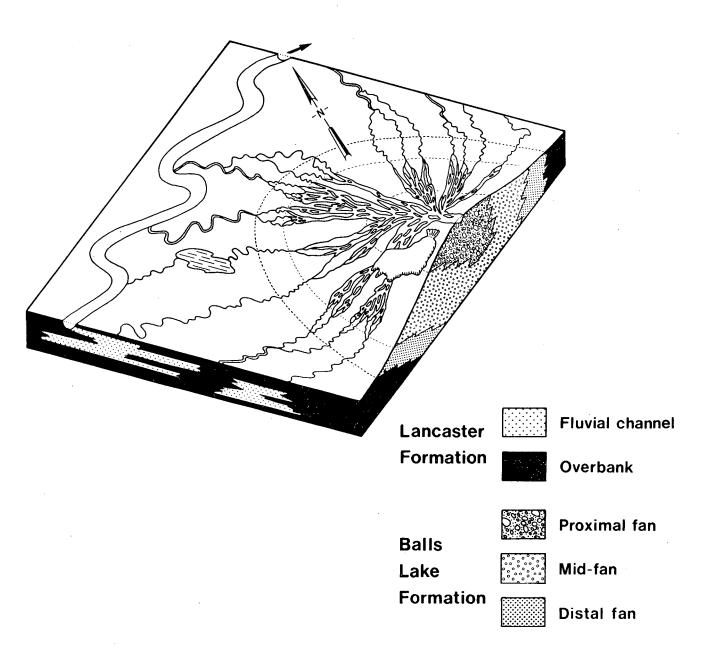


Fig. 5. Schematic alluvial fan model illustrating depositional setting and spatial distribution of Lancaster and Balls Lake Formation facies (modified after Caudill and Nance 1986).

tions of the rate of sedimentation in respective depositional systems produced an interfingering of the Balls Lake and Lancaster Formations as the fan prograded northwestward. Within the Balls Lake Formation, the encroachment of mid-fan facies into areas initially and finally occupied by the distal fan (Fig. 4) suggests progradation-retreat response of the fan to changing local relief and erosion rates within a southeasterly source area and is, hence, consistent with the paleocurrent data. Fan progradation requires marked relief to the southeast while intraclast alignment within debris flow conglomerates of the Balls Lake Formation suggest sedimentation was syndeformational. The model is therefore consistent with development of the fan ahead of an actively advancing allochthon as proposed by Currie and Nance (1983).

A closely analogous depositional model has been presented by Plint and van de Poll (1984) for Pennsylvanian sediments at the northeastern end of the fold-thrust belt (Fig. 1). Here. Westphalian redbeds of the Tynemouth Creek Formation are interpreted as the product of alluvial fans which, in response to the tectonic uplift and thrust emplacement of a source area to the southeast, prograded northwestward into a basin previously drained by a major northeasterly flowing fluvia1 system (Boss Point Formation). Further subsequently caused thrusting formations to be tectonically overridden and was followed by early Mesozoic extensional reactivation associated with opening of the offshore Fundy Basin during initial rifting of present Atlantic Ocean (Nadon Middleton 1984).

STRUCTURAL GEOMETRY AND DEFORMATIONAL HISTORY

The tectonic development of the Balls Lake fan (Nance and Warner 1986) is recorded southeast of Mispec Bay (Fig. 3) where the regional stratigraphy has been structurally inverted.

In this area, three major, coaxial fabric-forming events affect both the parautochthonous Balls Lake and Lancaster Formations and the structurally overlying allochthonous units. In the following discussion, these are designated D₁ to D₂, although their regional development is likely to have been diachronous and, in part, conjugate.

D₁ Structures

The earliest phase of Carboniferous deformation (D₁) records the northwestdirected thrusting that emplaced the Cape Spencer allochthons on surfaces now represented by the mylonitic basal contacts of the Cape Spencer granite both units of the underlying volcano-sedimentary section. Assolower greenschist (chlorite ciated zone) metamorphism accompanied the development of a pervasive, broadly southeast-dipping but variably expressed planar fabric (S1) that locally contains a strong but variably oriented extensional lineation (L1). Southeast of Saint John, Si is axial planar to rare, isoclinal microfolds (F1) that plunge gently northeast and southwest. To the west of the city (Fig. however. Sı associated is with northwest-verging overturned structures of regional extent (Rast et al. 1978; Parker 1984; Nance 1986).

Within the parautochthonous Balls Lake and Lancaster Formations of subzone 1 (Fig. 3), Si ranges from a wellspaced, protomylonitic solution cleavage in competent conglomerates and sandstones, to a closely spaced. chlorite-muscovite slaty cleavage in finer lithologies. Klongate sedimentary porphyroclasts, mica beards and conglomerate pebbles locally define an Li lineation that parallels Fi axes and plunges gently northeast and southwest The lineation has been at-(Fig. 3). tributed to both tectonic and sedimentary influences (Bradley 1984), latter being supported by its perpendicular orientation with respect to paleoflow within the host Balls Lake

Lancaster Formations such that and alignment of elongate pebbles may partreflect depositional processes (Caudill and Nance 1986). Based on the shape of conglomerate pebbles, the XY plane of strain in subzone 1 lies within a broadly flat-lying Si cleavage while the principal axis (X) parallels and Fi. Qualitative strain estimates (Warner 1985) plot in both the constrictional and flattening fields and show orientations relative to minor that suggest flattening structures during thrust emplacement coupled with extension parallel to contemporary fold axes.

In the allochthonous units of subzone 2 (Fig. 3), deformation markedly more intense. S₁ is commonly mylonitic and reflects substantial ductile shearing, thrust-related flattenand post-tectonic annealing in addition to pressure solution. defined by mylonitic quartz ribbons, porphyroclasts elongate and mica beards, is variable in orientation (Fig. 3) with an east-southeastplunging maxima taken to indicate the direction during stretching thrust In klippen of the Cape transport. Spencer granite, protomylonitic fabrics preserving primary granitic textures progressively give way to orthomylonites and ultramylonitic muscovite schists within discrete shear zones and towards basal thrust contacts. Isolated sigmoidal porphyroclasts indicate topto-northwest shear according to the criteria of Simpson and Schmid (1983). In the tectonically underlying volcano-sedimentary section, S1 is variably expressed as a closely spaced slaty cleavage. protomylonitic solution cleavage and orthomylonitic foliation. In the latter, sigmoidal, solutionmodified detrital porphyroclasts again indicate top-to-northwest shear and may be associated with optically continuous quartz ribbons produced through crystallographic slip, and core-and-mantle structures reflecting pronounced, posttectonic annealing. Qualitative strain estimates again plot in both the constrictional and flattening fields

(Warner 1985) with predominantly southsoutheast-plunging axes of elongation (X). However. observed strain in subzone 2 is complex and probably reflects the temporal overlap of various thrustspatial related processes such as shearing. flattening and pressure solution. Shearing during initial northwestward east-southeastthrusting produced plunging prolate ellipsoids, and was followed by a component of flattening that became increasingly important as thrust imbrication progressed. In addition, deformation involved significant mass transfer, particularly in the Cape Spencer granite where the conversion of a quartzo-feldspathic protolith to a muscovite-rich mylonite requires net loss of silica, part of which is represented by ubiquitous Si-parallel quartz veins that locally achieve thicknesses of over 5 metres (Alcock 1938).

D₂ and D₃ Structures

Subsequent Carboniferous deformation (D₂ and D₃) was broadly coaxial with D₁ and produced trains of asymmetric folds that verge both northwest more commonly, southeast (F_2) and, (F₂). Associated axial planar crenulation cleavages range from barely perceptible to intense fabrics dipping southeast and northwest respectively. The resultant fold belt (Fig. 6) is superimposed on the Di thrust terrain at Cape Spencer, is geometrically conjugate in profile, and is quite narrow since correlative fold closures rapidly become less frequent and more gentle north of Mispec Bay (Nance 1985). sociated D: and D: thrusts are marked by an intensification of their respective cleavages and folding but do not appear to juxtapose significantly different units and are likely to be of modest displacement relative to those of D1. F2 folds, distinguished only by their northwest vergence, plunge gently northeast and southwest and are largely confined to the northern portion of Coaxial but southeastsubzone 1.

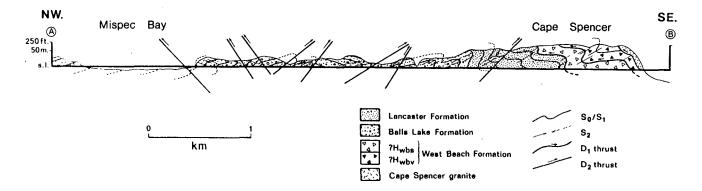


Fig. 6. Schematic cross section, Mispec Bay to Cape Spencer. See Figure 3 for section location (after Nance and Warner 1986).

verging F₂ folds are rare in areas of F₂ folding but become more abundant to the southeast. As both fold sets show similar structural style and texturally identical crenulation cleavages, they probably represent а conjugate folding/backfolding response to renewed or continued northwest-southeast comthat earlier produced D1. pression Asymmetric, conjugate kink sets with gently northwest and southeast plunging axes locally overprint D: and D: and are equally dispersed across the entire area (Nance and Warner 1986).

DISCUSSION AND INTERPRETATION

Major phases of Carboniferous deformation recorded in Westphalian sedimentary rocks southeast of Saint John reflect sustained northwest-southeast compression that was initially responsible for structural inversion of the regional stratigraphy during basementinvolved, northwest-directed thrusting, and was later accommodated by conjugate folding and backthrusting (Nance and The event strongly in-Warner 1986). fluenced deposition of the Balls Lake Formation as shown by facies relationships, pebble lithologies that match allochthonous units to the southeast, and northwest vectors of paleoflow that are perpendicular to fold axes (Caudill and Nance 1986). The Balls Lake Formation therefore provides both a deformational and depositional record of the event as suggested by Currie and Nance (1983).Syndepositional tectonic fabrics within the Balls Lake Formation. coupled with its lateral equivalence to Lancaster of the Formation (Caudill and Nance 1986), constrains the onset of deformation to the early Westphalian. Its duration, however, is less certain. Folding clearly affects Lancaster sedimentary rocks as young as Westphalian C (N. Rast, pers. comm. 1985) and may have intermittently continued to the Permian (Rast 1983). Deformed redbeds of the Lepreau Formation, assigned to the Triassic on the basis of reptile tracks (Sarjeant and Stringer 1978), might have provided an upper time limit for the event as they possess a southeast-dipping fracture folded cleavage and are about northeast- southwest axes (Stringer and However, Lepreau Forma-Lajtai 1979). tion siltstones have subsequently Mississippian (late Visean) vielded. spores so that the age of the formation is currently uncertain (Stringer and Burke 1985). Triassic redbeds elsewhere are undeformed.

Carboniferous sedimentation for much of Maritime Canada has been successfully modeled in terms of pull-apart basin development adjacent to major strike-slip faults that record significant syndepositional displacements (Bradley 1982; Yeo and Ruixing 1986). Although this is potentially consistent with the calc-alkaline assemblage of the enigmatic West Beach Formation (Strong et al. 1979), assuming that the latter is of Carboniferous age, this is clearly inconsistent with

the demonstrably Carboniferous Balls Lake and Lancaster Formations where sedimentation accompanied strong compressive deformation. Furthermore, the spatial coincidence of the fold-thrust belt with a major convergent bend in the Cobequid-Chedabucto fault system (Fig. 7), which is known to record significant, right-lateral Westphalian movement (Keppie 1982), stongly suggests that shortening in southern New Brunswick reflects late Carboniferous transpression at the western terminus of the Cobequid system where the vector strike slip is compressionally oblique to the fault trace. As illustrated by the regional strain ellipse (insert, Fig. 7), dextral transpression under these conditions would be accompanied by a northwest-southeast component of compression capable of producing fold-thrust orientations close1v those of southern New matching Brunswick.

Support for transpression as the underlying mechanism for deformation in southern New Brunswick is also evident within the fold-thrust belt itself. the absence of megascopic F1 structures southeast of Saint John, the widespread development of flattened conglomerate pebbles and a pervasive, subhorizontal, bedding-parallel S: cleavage within the parautochthon of subzone 1 (Fig. suggest that the granitic and volcanosedimentary allochthon, presently preserved on moderate to steeply dipping thrusts at Cape Spencer, was formerly more extensive. Hence the implied geometry of thrusting, in addition to being basement-involved, is downwardsteepening to the south. Furthermore. while mylonitic porphyroclasts within the allochthon of subzone 2 (Fig. consistently yield up-dip, top-tonorthwest shear sense, stretching lineations taken to indicate transport direction predominantly plunge eastsoutheast and hence, rightare, laterally oblique to their associated. southeast-dipping thrust surfaces.

A transpressional origin for the fold-thrust belt would also account for the regional, on-strike variations in

deformational style, orientation its intensity. Regional northwestand verging D₁ structures (Rast et al. 1978; Parker 1984) and post-tectonic greenschist facies metamorphism that culminates in the occurrence of garnet at Lorneville (Mosher and Rast 1984) southwest of Saint John (Fig. 1), absent southeast of the city where megascopic D1 folds are unknown and metamorphism is syntectonic and lies entirely within the chlorite (Nance and Warner 1986). Furthermore major allochthonous zones within the fold-thrust belt are not 1aterally persistent but rather show en echelon trends. Thus the intensely deformed of the Lorneville zone peninsula (Currie 1984) does not extend east of Saint John but instead appears to sidestep to that of Cape Spencer where terminates to the northeast and may again side-step seawards (Fig. 1). Similarly, the highly deformed zone west of Lepreau also terminates to the northeast and may side-step to that of Such closely spaced. on-Lorneville. strike discontinuities in deformational geometry, timing and intensity are not readily resolved within a simple overthrust system but rather suggest differing degrees of convergence on separright-stepping wrench faults. ate. faults segment the fold-thrust These belt (Fig. 1), are synthetic with reoffshore Cobequidspect to the Chedabucto system, and shallow into thrusts to form positive flower struc-Evidence that this may be the tures. case can be found at Musquash Harbour (Fig. 8) where the thrust termination of one such dextral shear would provide an explanation for otherwise anomalous, northwest-southeast fold trends at the western end of the Lorneville belt (Parker 1984: Nance 1986).

Carboniferous deformation on Western Head (Fig. 8) mimics that described by Rast et al. (1978) with major recumbent D₁ folds cut by two sets of younger cleavages. However, whereas the third deformational phase (D₂) corresponds in style and orientation with the D₂ backthrusting event south—

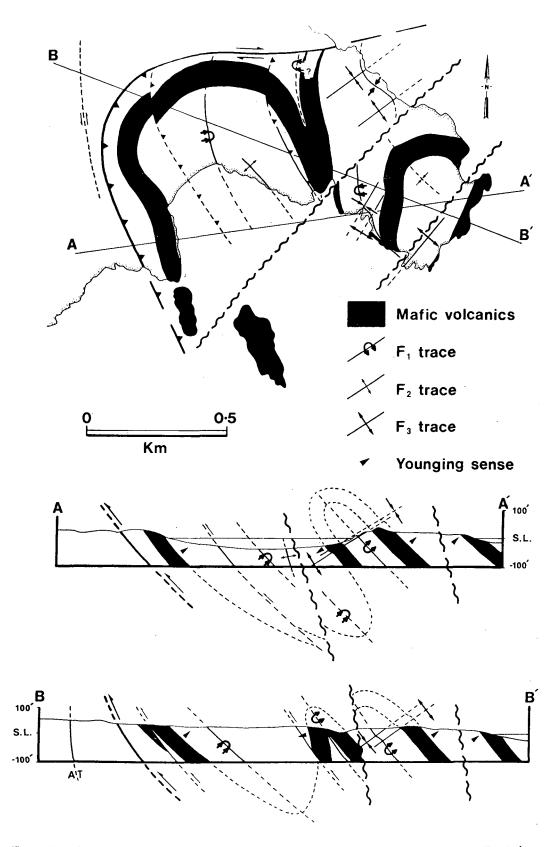


Fig. 7. Geologic sketch map and interpretive cross sections of Western Head (see Figure 8 for location).

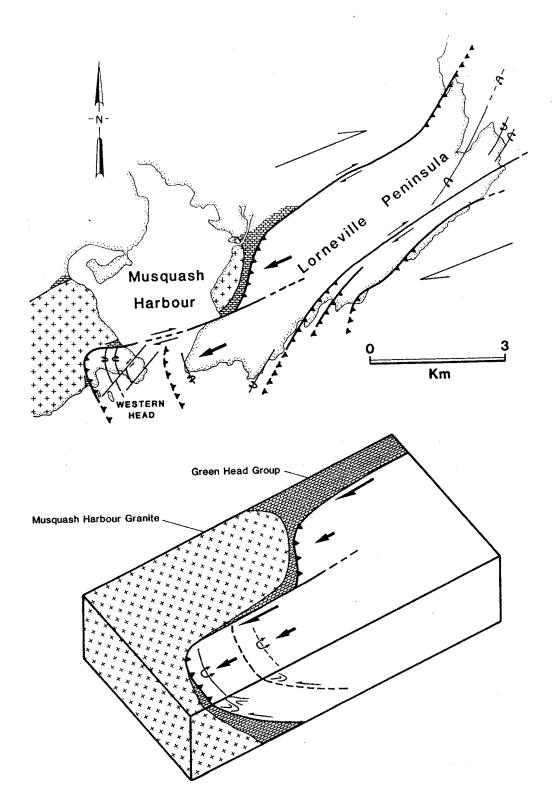


Fig. 8. Interpretation of anomalous cross-folds at the western end of the Lorneville belt as thrust termination of dextral shear buttressed against a major granitoid and detached on carbonates of the Green Head Group.

east of Saint John, the earlier two phases (D₁ and D₂), although broadly coaxial and coplanar, are perpendicular to their equivalent folds southeast of Saint John and trend northwest-south-In this area D1, which records the regional early thrusting event, occurred in response to southwestdirected transport and produced major. southwest-vergent overturned structures а pervasive. beddingsubparallel Si cleavage 8). (Fig. Renewed or continued thrusting (D_2) produced coaxial folds (F1) overturned to the southwest and a pervasive S₂ cleavage that is inclined at a shallow angle to S1. D₃, however, records regional backthrusting with the development of southeast-vergent, overturned folds (F₃) and a strong, northwestdipping, axial planar crenulation. distribution of the anomalous northwest-southeast folds at the western end of the Lorneville belt (Fig. 9) suggests that dextral movement on synthetic wrench faults was here buttressed against a major, ?Hadrynian granitoid and terminated in southwestdirected thrusting detached on carbonates of the ?Helikian Green Head Group (Nance 1986).

Nance and Warner (1986) have therefore proposed a tectonic model for late Carboniferous deposition and deformation of the Balls Lake Lancaster Formations southeast of Saint John in which thrusting is attributed to transpression rather than simple convergence (Fig. 10). In character convergent wrench settings (Harding and Lowell 1979), individual upward-splaying faults shallow outwards into near-surface thrusts to define a positive flower structure over a synthetic, convergent wrench fault subparallel to the present Fundy shore. lift and structural inversion over the wrench fault provides the southeasterly source area for the Ball Lake alluvial which then fed the meandering stream system of the Lancaster Formation further north. However, with continued displacement on the wrench system, thrusting progressively overrode the Balls Lake and Lancaster Formations and produced the area's present structural geometry in which floodplain facies of the Lancaster Formation and fan facies of the Balls Lake Formation are overthrust, in turn, by their deequivalents, units of ?Eocambrian volcano-sedimentary assemblage and, finally, by the Cape Spencer granite.

On a regional scale, a model involving the development of positive flower structures over en echelon, convergent wrench faults synthetic to a

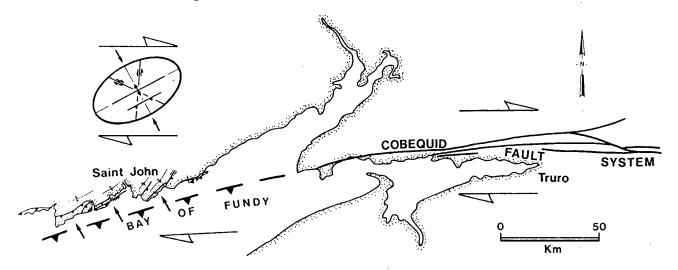


Fig. 9. Simplified structural map of the Bay of Fundy illustrating the coincidence of thrusting in the Saint John region with a major compressive bend in the Cobequid-Chedabucto fault system (after Nance and Warner 1986). Composite strain ellipse (Harding 1974) indicates predicted fold-thrust orientations during dextral shear (Saint John structures modified after Mosher and Rast 1984).

deeply listric, Cobequid-Chedabucto system (Fig. 11) might also account for significant differences in source area indicated by the conglomerate pebbles of individual fan complexes. In contrast to the Balls Lake fan where conglomerate pebbles can be largely

matched to rocks of the New Brunswick Avalon terrane, those of the Tynemouth Creek Formation contain possible contributions from both the Meguma Terrane and the, then closer, Cobequid terrane (Plint and van de Poll 1982). The onstrike segmentation of individual fan

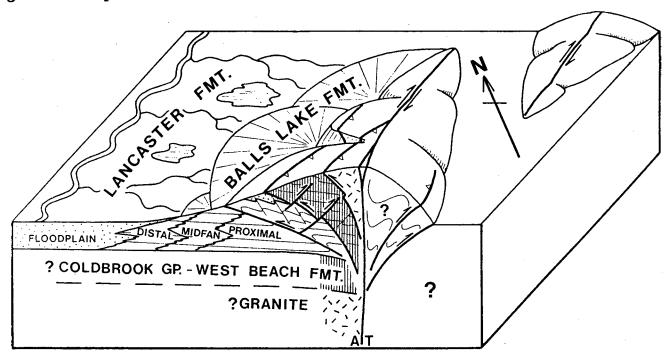


Fig. 10. Conceptual model for late Carboniferous deposition and deformation of the Lancaster and Balls Lake Formations through syndepositional thrusting and the development of a positive flower structure during regional dextral transpression (after Nance and Warner 1986).

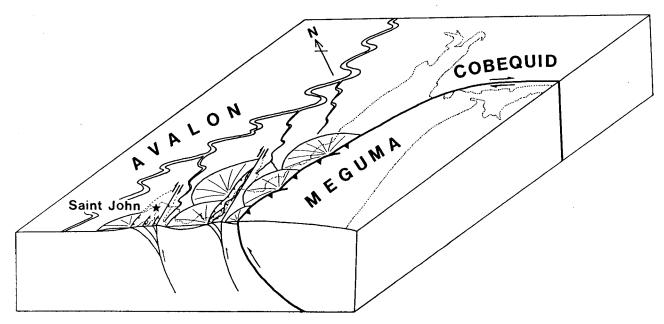


Fig. 11. Regional development of positive flower structures over en echelon. convergent wrench faults synthetic to the deeply listric Cobequid-Chedabucto fault system as an explanation for provenance variation within Westphalian alluvial fan complexes.

basins suggested by these variations in provenance, while counter to that expected for simple overthrust systems, is the predicted pattern of convergent wrench settings.

ACKNOWLEDGEMENTS

Support for this project has been provided by the Ohio University Research Council (OURC 9710) and Baker (85-5)and is gratefully For their assistance, acknowledged. encouragement and stimulating discussions, the author is particularly indebted to S.M. Barr, M.R. Caudill, K.L. Currie, L.R. Fyffe, R.H. Grant, McCutcheon, J.B. Murphy, I.M. S.R. Patel, R.K. Pickerill, N. Rast, A.A. Ruitenberg, J.A.R. Stirling. Stringer, S.K. Tanoli, T.C. Teng, H.W. van de Poll, J.B. Warner, S.E. Watters Ken Currie and and P.F. Williams. Sheila Watters are further acknowledged for their constructive reviews of the final manuscript.

- ALCOCK, F. J. 1938. Geology of the Saint John region, New Brunswick. Geological Survey of Canada, Bulletin 210, 65 p.
- BRADLEY, D. C. 1982. Subsidence in Late Paleozoic basins in the Northern Appalachians. Tectonics, 1, pp. 107-123.
- BRADLEY, L. M. 1984. Structural analysis of deformed Carboniferous strata, Mispec Beach, southern New Brunswick. Unpublished M.S. thesis, State University of New York at Albany, 134 p.
- BULL, B. B. 1972. Recognition of alluvial-fan deposits in the stratigraphic record. Society of Economic Paleontologists and Mineralogists, Special Publication 19. pp. 290-303.
- Special Publication 19, pp. 290-303.

 CAUDILL, M. R., and NANCE, R. D. 1986. Variscan tectonostratigraphy of the Mispec Group, southern New Brunswick: stratigraphy and depositional setting. *In* Current Research, Part A, Geological Survey of Canada, Paper 86-1A, pp. 343-350.
- CURRIE, K. L. 1984. A reconsideration of some geological relations near Saint John, New Brunswick. *In* Current Research, Part A, Geological Survey of Canada, Paper 84-1A, pp. 193-201
- ______1986. The boundaries of the Avalon tectonostratigraphic zone, Musquash Harbour-Loch Alva region, southern New Brunswick. *In* Current Research, Part A, Geological Survey of Canada, Paper 86-1A, pp. 333-341.
- CURRIE, K. L., and NANCE, R. D. 1983. A reconsideration of the Carboniferous rocks of Saint

- John, New Brunswick. *In* Current Research, Part A, Geological Survey of Canada, Paper 83-1A, pp. 29-36.
- CURRIE, K. L., NANCE, R. D., PAJARI, G. K., Jr., and PICKERILL, R. K. 1981. Some aspects of the pre-Carboniferous geology of Saint John, New Brunswick. *In* Current Research, Part A, Geological Survey of Canada, Paper 81-1A, pp. 23-30.
- HARDING, T. P. 1974. Petroleum traps associated with wrench faults. American Association of Petroleum Geologists Bulletin, 58, pp. 1290-1304.
- HARDING, T. P., and LOWELL, J. D. 1979. Structural styles, their plate tectonic habitats, and hydrocarbon traps in petroleum provinces. American Association of Petroleum Geologists Bulletin, 63, pp. 1016-1058.
- HAYES, A. O., and HOWELL, B. G. 1937. Geology of Saint John, New Brunswick. Geological Society of America, Special Paper 5, 146 p.
- KEPPIE, J. D. 1982. The Minas Geofracture. In Major structural zones and faults of the Northern Appalachians. Edited by P. St-Julien and J. Beland. Geological Association of Canada, Special Paper 24, pp. 263-280.
- McCUTCHEON, S. R. 1984. Geology of the gold bearing rocks in the Lorneville-Lepreau area. New Brunswick Department of Natural Resources, Mineral Resources Division, Ninth Annual Review of Activities, Information Circular 84-2, pp. 2-6.
- McCUTCHEON, S. R., and RUITENBERG, A. A. 1984. Geology of Annidale-Nerepis area, southern New Brunswick. New Brunswick Department of Natural Resources, Geological Surveys Branch, Plates 84-1 and 84-4.
- MOSHER, S., and RAST. N. 1984. The deformation and metamorphism of Carboniferous rocks in Maritime Canada and New England. *In* Variscan tectonics of the North Atlantic region. *Edited by D. H. W. Hutton and D. J. Sanderson. Geological Society (London)*, Special Publication 14, pp. 233-244.
- NADON, G. C., and MIDDLETON, G. V. 1984. Tectonic control of Triassic sedimentation in southern New Brunswick: Local and regional implications. Geology, 12, pp. 619-622.
- NANCE, R. D. 1985. Alleghenian deformation in the Mispec Group, Saint John Harbour, New Brunswick. *In* Current Research, Part A, Geological Survey of Canada, Paper 85-1A, pp. 7-13.
- 1986. Evidence of a transpressional origin for the Variscan fold-thrust belt in southern New Brunswick. Geological Society of America, Abstracts with Programs, 18, (1), p. 57.
- Abstracts with Programs, 18, (1), p. 57.

 NANCE, R. D., and WARNER, J. B. 1986. Variscan tectonostratigraphy of the Mispec Group, southern New Brunswick: structural geometry and deformational history. In Current Research, Part A, Geological Survey of Canada, Paper 86-1A, pp. 351-358.
- PARKER, J. S. D. 1984. Geological relationships of basement to cover, Musquash Harbour to Black River, Saint John area, southern New Brunswick. Unpublished M.Sc. thesis, University of New Brunswick, 326 p.
- PLINT, A. G., and VAN DE POLL, H. W. 1982. Allu-

- vial fan and piedmont sedimentation in the Tynemouth Creek Formation (Lower Pennsylvanian) of southern New Brunswick. Maritime Sediments and Atlantic Geology, 18, pp. 104-128.
- _____ 1984. Structural and sedimentary history of the Quaco Head area, southern New Brunswick. Canadian Journal of Earth Sciences, 21, pp. 753-761.
- POOLE, W. H. 1967. Tectonic evolution of the Appalachian region. Royal Society of Canada, Special Paper 4, pp. 9-51.
- RAST, N. 1983. The Northern Appalachian traverses in the Maritimes of Canada. *In* Profiles of orogenic belts. *Edited by* N. Rast and F. M. Delany. American Geophysical Union, Geodynamics Series, Vol. 10, pp. 243—274.

 _______ 1984. The Alleghenian orogeny in eastern
- North America. In Variscan tectonics of the North Atlantic region. Edited by D. H. W. Hutton and D. J. Sanderson. Geological Society (London), Special Publication 14, pp. 197-218.
- RAST, N., and GRANT, R. H. 1973. Transatlantic correlation of the Variscan-Appalachian orogeny. American Journal of Science, 273, pp. 572-579.
- RAST, N., GRANT, R. H., PARKER, J. S. D., and TENG, T. C. 1978. The Carboniferous deformed rocks west of Saint John, New Brunswick. In Guidebook for fieldtrips in southeastern Maine and southwestern New Brunswick. Edited by A. Ludman. New England Intercollegiate Geological Conference 70th Annual Meeting, Queens College Press, Flushing, New York, pp. 162-173.
- RUITENBERG, A. A. 1984. Geology and mineralogy of gold deposits in the Cape Spencer-Black River area. New Brunswick Department of Natural Resources, Mineral Resources Division, Ninth Annual Review of Activities, Information Circular 84-2, pp. 7-15.
- Circular 84-2, pp. 7-15.
 RUITENBERG, A. A., VENUGOPAL, D. V., and GILES, P. S. 1973. Fundy Cataclastic Zone: evidence for post-Acadian penetrative deformation. Geological Society of America Bulletin, 84, pp. 3029-3044.
- RUITENBERG, A. A., GILES, P. S., VENUGOPAL, D. V., BUTTIMER, S. M., McCUTCHEON, S. R., and CHANDRA, J. 1979. Geology and mineral deposits, Caledonia area. Mineral Resources Branch, New Brunswick Department of Natural Resources, Memoir 1, 213 p. and maps.
- RUST, B. R. 1972. Structure and process in a braided river. Sedimentology, 18, pp. 221-245.
- SARJEANT, W. A., and STRINGER, P. 1978. Triassic reptile tracks in the Lepreau Formation, southern New Brunswick, Canada. Canadian Journal of Earth Sciences, 15, pp. 594-602.
- SIMPSON, C., and SCHMID, S. 1983. An evaluation of criteria to deduce the sense of movement in sheared rocks. Geological Society of America Bulletin, 94, pp. 1281-1288.
- STOPES, M. C. 1914. The "Fern Ledges" Carboniferous flora of Saint John, New Brunswick. Geological Survey of Canada, Memoir 14
- STRINGER, P., and BURKE, K. B. S. 1985. Structure in southwest New Brunswick. In "Fredericton 85" field excursions. Edited by R. K. Pickerill, C. K. Mawer and L. R. Fyffe. Geological Association of Canada-Mineralogical Association

- of Canada, 3, pp. 1- 34.
- STRINGER, P., and LAJTAI, E. Z. 1979. Cleavage in Triassic rocks of southern New Brunswick, Canada. Canadian Journal of Earth Sciences, 16, pp. 2165-2180.
- STRONG. D. F., DICKSON, W. L., and PICKERILL, R. K. 1979. Chemistry and prehnite-pumpellyite facies metamorphism of calc-alkaline Carboniferous volcanic rocks of southeastern New Brunswick. Canadian Journal of Earth Sciences, 16, pp. 1071-1085.
- TANOLI, S. K., PICKERILL, R. K., and CURRIE, K. L. 1985. Distinction of Eocambrian and Lower Cambrian redbeds, Saint John area, southern New Brunswick. *In* Current Research, Part A, Geological Survey of Canada, Paper 85-1A, pp. 699-702.
- VAN DE POLL, H. W. 1970. Stratigraphical and sedimentological aspects of Pennsylvanian strata in southern New Brunswick. Unpublished Ph.D. thesis, University of Wales, 140 p. WARNER, J. B. 1985. Variscan fabrics and
- WARNER, J. B. 1985. Variscan fabrics and structural geometry of the Mispec-Cape Spencer region, Saint John, New Brunswick. Unpublished M.S. thesis, Ohio University, 94 p.
- WARDLE, R. J. 1978. The stratigraphy and tectonics of the Greenhead Group: Its relation to Hadrynian and Paleozoic rocks, southern New Brunswick. Unpublished Ph. D. thesis, University of New Brunswick, 294 p.
- YEO, G. M., and RUIXING, G. 1986. Late Carboniferous dextral movement on the Cobequid-Hollow fault system, Nova Scotia: evidence and implications. In Current Research, Part A, Geological Survey of Canada, Paper 86-1A, pp. 399-410.